

TOWN AND COUNTRY PLANNING ACT 1990 - SECTION 77 AND TOWN AND COUNTRY PLANNING (INQUIRIES PROCEDURE) (ENGLAND) RULES 2000

John Neale MA IHBC

PROOF OF EVIDENCE ON BEHALF OF THE HISTORIC BUILDINGS AND MONUMENTS COMMISSION FOR ENGLAND (HISTORIC ENGLAND)

HE1/6 APPENDIX 5: Views of Norwich

Application for planning permission for the comprehensive redevelopment of Anglia Square and adjacent land on Edward Street for up to 1250 dwellings, hotel, ground floor retail and commercial floorspace, cinema, multi-storey car parks, place of worship and associated works to the highway and public realm areas, Anglia Square, Norwich, by Weston Homes PLC.


Local Planning Authority Application reference: 18/00330/F PINS reference: APP/G2625/V/19/3225505 [THIS PAGE INTENTIONALLY BLANK]

HE1/6

APPENDIX 5: Views of Norwich

Item 01	The Cathedral of the Holy & Undivided Trinity
ltem 02	Norwich Castle, seen from the Market Place
Item 03	The City Walls – a tower on Carrow Hill
ltem 04	The City Walls – on Chapel Field Road
ltem 05	Looking north along Wensum Street
Item 06	Looking north across Fye Bridge
ltem 07	Looking south-east from Fye Bridge
Item 08	Looking south-east from Fye Bridge – the clock tower of City Hall and the tower of St Peter Mancroft
Item 09	Norwich Castle seen from St. Peter Mancroft
ltem 10	The tower of St. Peter Mancroft and the clock tower of City Hall
ltem 11	Along St. Giles Street to St. Giles Church
ltem 12	The cathedral church of St. John the Baptist seen from St. Giles Street
Item 13	The tower of St. Giles Church and the clock tower of City Hall seen from the footbridge over Grapes Hill
Item 14	Looking down Cow Hill and across to the wooded ridge north of the Wensum
ltem 15	A view from Queen's Road to modern development between Surrey Street and All Saints Green
Item 16	On All Saints Green
Item 17	All Saints Church and Westlegate Tower


ltem 18	A contrast of scale – the "Quad" (Pablo Fanque House) on All Saints Green
ltem 19	The Quad (Pablo Fanque House) on All Saints Green
ltem 20	Looking south from Magdalen Street to the castle
ltem 21	A glimpse of Norwich Castle
Item 22	St. Peter Hungate, St. George Tombland and the cathedral spire
Item 23	Norwich from St. James' Hill
ltem 24	From Whitefriars Bridge – the clock tower of City Hall and three church towers
ltem 25	The cathedral tower and spire from Bishopgate



01 – The Cathedral of the Holy & Undivided Trinity



02 – Norwich Castle, seen from the Market Place



03 – The City Walls – a tower on Carrow Hill



04 – The City Walls – on Chapel Field Road



05 – Looking north along Wensum Street




06 – Looking north across Fye Bridge



07 – Looking south-east from Fye Bridge



08 – Looking south-east from Fye Bridge – the clock tower of City Hall and the tower of St Peter Mancroft



09 – Norwich Castle seen from St. Peter Mancroft



10 – The tower of St. Peter Mancroft and the clock tower of City Hall



11 – Along St. Giles Street to St. Giles Church



12 – The cathedral church of St. John the Baptist seen from St. Giles Street



13 – The tower of St. Giles Church and the clock tower of City Hall seen from the footbridge over Grapes Hill



14 - Looking down Cow Hill and across to the wooded ridge north of the Wensum



15 – A view from Queen's Road to modern development between Surrey Street and All Saints Green




16 – On All Saints Green




17 – All Saints Church and Westlegate Tower



18 - A contrast of scale - the "Quad" (Pablo Fanque House) on All Saints Green




19 - The Quad (Pablo Fanque House) on All Saints Green



20 - Looking south from Magdalen Street to the castle



21 – A glimpse of Norwich Castle



22 – St. Peter Hungate, St. George Tombland and the cathedral spire



23 – Norwich from St. James' Hill



24 – From Whitefriars Bridge – the clock tower of City Hall and three church towers



25 – The cathedral tower and spire from Bishopgate

[THIS PAGE INTENTIONALLY BLANK]