

# The Norwich Society's Local List

September 2012

Published by The Norwich Society The Assembly House, Theatre Street, Norwich NR2 1RQ Registered charity no. 311118

All rights reserved. No part of this publication may be reproduced, stored in a retrieval system, or transmitted, in any form or by any means, electronic, mechanical, photocopying, recording or otherwise, without the prior permission of the publishers.

© The Norwich Society 2012 Printed by EJR Print Limited, Norwich. (01603 446197)

# CONTENTS

Ackn	owledgements	V
Introd	duction	vi
1	Townscape value	vii
2	Architectural value	viii
3	Historic value	ix
4	Community value	x
5	Condition	xi
Conclusion		xii
Index	res	
	by roads	1
	by types of building	7
	by area	13
The L	Local List	1 - 135

#### **ACKNOWLEDGEMENTS**

The Norwich Society wishes to thank everyone who took part in this ground-breaking project. There were those who planned it, drew up the criteria, liaised with English Heritage and Norwich City Council and those who quite literally 'walked the streets' recording and photographing buildings. There was the panel of three professionals with expertise in the arts, architecture and conservation who reviewed these building profiles, removing some and adding information to others. Then came the preparations for the display and public consultation in the Forum during Heritage Open Days in September 2011. Some of those who took part were involved at every stage.

Members of the Norwich Society who took part were all volunteers, but we are also indebted to the members of staff at Norwich City Council and English Heritage for the time, advice and guidance they gave us during their already busy working days.

Our thanks are also due to everyone who filled in Comment forms during the public consultation. These comments were integral to the process. And last, but of course very much not least, we thank all those who live (or lived) in the buildings included in this Local List.

In *The Good Practice Guide to Local Heritage Listing* English Heritage has identified this project as one of good practice with volunteers. Details about how the project was undertaken are posted on their website: official recognition for everyone involved.

Vicky Manthorpe
Secretary to the Trustees of the Norwich Society

September 2012

### Introduction

Norwich has many fine buildings that are important to each local area. Many are not widely known or celebrated. The Norwich Society's Local List covers the area of the City within the outer Ring Road but excludes official Conservation Areas. It is a record of buildings that although not officially 'listed' by English Heritage for their national importance, are nevertheless of local significance. All the buildings selected contribute to their area's sense of place by a combination of their architectural or historical significance, or by being of use to the community. Some are local landmarks.

The project began in 2008 when, in consultation with Norwich City Council and English Heritage, a Steering Committee planned the project and drew up guidelines for the teams of volunteers who really did 'walk the streets' recording and photographing buildings. The sifting process was done by the Steering Committee and through regular meetings of all the volunteers. The building details were then translated into a database formula, much as you see in the following pages. A panel of three professionals with expertise in the arts, architecture and conservation then reviewed the building profiles, removing some buildings and adding information to others. The owners and tenants of the buildings to be included were then contacted for their comments, and their concerns addressed.

The next stage was a pubic consultation through the medium of a photographic exhibition in the Forum during Heritage Open Days in September 2011. For this, buildings illustrating the core criteria were selected and re-photographed professionally. These photographs were mounted on display panels with texts explaining the five criteria used to decide the buildings to be included: townscape value, architectural value, historic value, community value and condition. At the same time the data was uploaded to our website. The exhibition was advertised in the Heritage Open Days booklet and through coverage in the local press.

During the exhibition members who had taken part in the project were on hand to answer questions. Information about all 122 chosen buildings, which include bridges, churches, factories, housing, offices, public houses, schools and shops, were available in bound folders. Visitors were asked to complete Comment forms with corrections, additions or nominations for buildings we had missed. After the consultation these were assessed and the draft list amended wherever necessary. The buildings in this folder are the final list.

### 1 Townscape value

Townscape value was the first of the five criteria considered when deciding if a building would be included in the Local List. It relates to a building's visual impact and physical presence within a community.

Obvious examples of buildings with townscape value are the churches and chapels that are the focal points or landmarks in a community. Mile Cross Methodist Church is a well-known local landmark with its prominent position and distinctive angular form. Another example is George White Junior School, a familiar reference point and local landmark because of its scale and elevated position. County Hall is also a notable example, although its significance is to the City as a whole. All three buildings were awarded the maximum of three points for their importance as focal points within the townscape.

The contribution of other buildings might not be so obvious: for example a shop or a pub on the corner of a street might provide a familiar reference point that helps to identify an area, such as the former Co-op building on Silver Road, and the bridge carrying Hall Road over the course of the old railway line. Both these were awarded two points because they help to define the character of their area.

Norwich's many good examples of nineteenth-century terraced housing, such as the houses on City Road, create their area's sense of place. They were given two points for their 'Group value', which is important in defining the character of their area.

Buildings that have minor significance within the townscape can be said to be 'in keeping' with the character of their area. They were given one point for their townscape value.

### 2 Architectural value

Architectural value was the second of the five criteria considered. It relates to a building's design. Buildings were divided into four categories: buildings by a well-known local or national architect, buildings that are good examples of their period, buildings fairly typical of their period and buildings designed to be totally utilitarian.

Buildings that had been designed by a well-known local or national architect were given three points. Jonathan Scott Hall on Thorpe Road (1860s) and Potters House Church on Dereham Road (1904) were both designed by AF Scott in a lively Gothic revival style. The Territorial Army Centre on Aylsham Road (1939) and St Alban's Church on Grove Walk (1932-8) were designed by Cecil Upcher, another local architect and early member of the Norwich Society. A later example is the Angel Road Infant School and Sure Start Centre which was designed by City architect Leonard G Hanaford in 1954 in the modern steel-framed style, seen also in David Percival's Hewett School.

Buildings that attempted to achieve a higher level of aesthetic quality and were good examples of their period received two points. The Constitution Public House on Constitution Hill (1920s) is a good example. It is in a 'Tudor-bethan' cottage style, as is the Artichoke Public House on Magdalen Street.

Buildings that are fairly typical of their period were given one point, while utilitarian, purely functional buildings without any architectural style or features were given no points for their architectural value.

### 3 Historic value

Historic value was the third criteria. It relates to a building's age, with the oldest buildings scoring most highly.

Pre-1840 buildings, such as 122 Barrack Street, scored the maximum three points.

Buildings dating from 1840-1914 were given two points. Examples include the small Jewish Burial Chapel in Earlham Cemetery (1856), the LSE 'Gothic Works' (1898) on Hardy Road and the former Shoe Factory on the corner of Silver Road and Sprowston Road (1907).

The former Steward and Patteson Brewery HQ on Barrack Street is dated 1928 and therefore scored one for its historic value. These industrial buildings testify to the City's important industrial heritage, which is also reflected in their community value scores (see 4 below).

Although significant buildings that are post-1945 received no points for historic value, they may nevertheless score maximum points on condition or architectural and community value and at least one point on townscape value.

### 4 Community value

Community value, the fourth criteria considered, was concerned with a building's amenity value. Buildings were assessed for their importance to the local community or to the City as a whole.

Buildings that have had a use that is significant to the City as a whole, such as the Pump Houses on Waterworks Road, received maximum points. Buildings that may be considered valuable to their local communities, such as corner shops, community halls and local pubs, received two points. The shops at Bunnett Square, the Perseverance Public House and Sloughbottom Park are all examples of these well-built community facilities. The Florida Shoe Factory on Dibden Road is a rare survivor of Norwich's recent industrial past, it was originally the Eagle Shoe Works built by Chittocks c.1911-12. The Nurses' Home on Bowthorpe Road (1903) is another well-designed building that is of value to the local community. Buildings of no importance to their communities received no points.

### 5 Condition

Condition was the fifth, and last, criteria. It relates to the extent of a building's alterations visible from the road.

Buildings were divided into four categories. Those that appear to be in original condition scored the maximum of three points. The pair of houses on Magdalen Road is a good example of mid nineteenth-century houses in original condition. The terraced houses in College Road (late 1800s) and the Cecil Road houses (early twentieth century) are two further examples of whole terraces still in original condition.

Where a building has undergone minor alterations that can easily be reversed, such as the replacement of windows, doors or chimneystacks, two points were given. Examples are the former Baptist Church on Silver Road, which has replacement doors and a ramped entrance at the west end, and Earlham Library on Colman Road which has some replacement uPVC windows.

Buildings with significant visible extensions, such as a garage, which did not affect the appearance of the principal part of the building were given one point. For example, the relatively recent single-storey lodge added to the Care Home on Silver Road does not detract from the appearance of this former Rectory.

Buildings that have been altered to the extent that the original appearance cannot be brought back received no points for condition.

### Conclusion

Visitors to the exhibition and consultation at HODs in 2011 made very clear, by their comments, interest and enthusiasm, how pleased they were that this is a 'local' list. Too often the 'everyday' buildings of the City, indeed any city, are overlooked. It also showed how a local list can encourage communities to recognise and celebrate the value of the buildings, sites or landscapes that contribute to their area's sense of place.

It has identified some of the many buildings that give our city its local historic distinctiveness. This might relate to patterns of settlement, or cultural landscapes visible as remains of earlier industrial or agricultural activities. All will provide evidence about the historic environment. The Mousehold Pavilion, currently Zak's restaurant on Mousehold Heath, is such a building. As a former pleasure pavilion, it overlooks the heath which is the remnant of Norwich's original rural setting.

It is the intended that the list will be published as an historical resource with the purpose of promoting the heritage of Norwich. Copies of the list will be placed on the Norwich Society's website (www.thenorwichsociety.co.uk) and at the Norfolk Historic Environment Record at Gressenhall, the Millennium Library Local Studies section and the Norfolk Record Office.

The Norwich Society also wishes to pass the list of buildings to Norwich City Council who worked with us in establishing the criteria. The Council has agreed in principle that the buildings on the list will form the basis for compiling its own Norwich City Council Local List which will be attached as an appendix to the forthcoming Development Management Policies Plan. While inclusion on the Norwich Society's Local List does not afford the same protection as that given to a nationally listed building, it does ensure that 'material consideration' is given when demolition or re-development is proposed.

# Norwich Society Local Listing Project Index by Roads

Address	Area of City	Type of Building	Page
Bread and Cheese Public House (formerly The Queen Victoria), 111 Adelaide Street	Heigham	Public House, Brewery	1
The Perseverance Public House, 35/37 Adelaide Street	Heigham	Public House, Brewery	2
Angel Road Junior School, Angel Road	Sewell	School	3
Norwich City Sure Start Centre and Angel Road Infant School, Angel Road	Mile Cross	School	4
Arlington House, Arlington Lane	Golden Triangle	Housing	5
City Christian Centre, (former Methodist Church) Armes Street	Heigham	Church, Chapel	6
Edward VII Public House, 63 Aylsham Road	Mile Cross	Public House, Brewery	7
Hamlin Court, 230 Aylsham Road	Mile Cross	Housing	8
Mile Cross Methodist Church, Aylsham Road	Mile Cross	Church, Chapel	9
TA Centre, 325 Aylsham Road	Mile Cross	Public Service, Utility	10
124 Barrack Street	Thorpe	Public House, Brewery	11
Former Steward and Patteson Brewery Office (now QD HQ), Barrack Street/Silver Road	Thorpe	Public House, Brewery	12
The Lollard's Pit, formerly Bridge House Public House, Bishop Bridge Road	Thorpe	Public House, Brewery	13
Norwich Community Hospital, Bowthorpe Road	Heigham	Public Service, Utility	14
Woodlands House Nurses Home, Norwich Community Hospital, Bowthorpe Road	Heigham	Public Service, Utility	15
The Branford Stores Public House, 3 Branford Road,	Sewell	Public House, Brewery	16
2 Britannia Road	Thorpe	House	17
4-8 (even) Britannia Road	Thorpe	House	18
Norwich Society Local Listing Survey - September 2012			Index by Roads

Address	Area of City	Type of Building	Page
Cameron House, Britannia Road	Thorpe	Housing	19
West End Retreat Public House, Browne Street	Heigham	Public House, Brewery	20
21/23 Brunswick Road	Golden Triangle	Housing	21
Magdalen Gates School, Bull Close Road	Sewell	School	22
1-41 (odd) and 4-50 (even) Buxton Road	Mile Cross	Housing	23
2a Buxton Road	Mile Cross	Housing	24
63 Caernarvon Road	Golden Triangle	Housing	25
Cricket Pavilion Carshalton Road	Lakenham	Sports pavilion	26
27-39 (odd) Cecil Road	Lakenham	Housing	27
48-58a (even) Christchurch Road	Golden Triangle	Housing	28
51-59 (odd) Christchurch Road	Golden Triangle	Housing	29
35-43 (odd) City Road	Lakenham	Housing	30
45-85 (odd) City Road	Lakenham	Housing	31
Smithfield Villas,101-105 (odd) City Road	Lakenham	Housing	32
St Mark's Terrace, 30-52 (even) City Road	Lakenham	Housing	33
Reservoir Building, City Road/Hall Road AKA Pump House	Lakenham	Public Service, Utility	34
Tudor House, corner Clarence Road/Lower Clarence Road	Thorpe	Housing	35
55-61 (odd) College Road	Golden Triangle	Housing	36
190-192 College Road	Golden Triangle	Housing	37
197, 199 College Road	Golden Triangle	Housing	38
200/226 (even) College Road	Golden Triangle	Housing	39
Southways, 1A College Road	Golden Triangle	Housing	40
Bunnett Square, 131 - 139 (odd) and 132 - 148 (even) Colman Road	Golden Triangle	Shop, Office, Factory	41
Colman Infant School Colman Road	Golden triangle	School	42
Earlham Library, Colman Road	Golden Triangle	Public Service, Utility	43
Norwich Society Local Listing Survey - September 2012	**		Index by Roads

Address	Area of City	Type of Building	Page
80 and 80A Connaught Road	Heigham	Corner Shop and workshop	44
Former Constitution Public House, 140 Constitution Hill	Sewell	Public House, Brewery	45
5 Constitution Opening	Sewell	Housing	46
225 Dereham Road	Heigham	Housing	47
303-319 (odd) Dereham Road	Heigham	Housing	48
Notre Dame Preparatory School, 147 Dereham Road	Heigham	School	49
Park Cottage, Dereham Road	Heigham	Housing	50
Potters House Church, Dereham Road	Heigham	Church, Chapel	51
Former Queen Charlotte Public House, 286 Dereham Road	Heigham	Public House, Brewery	52
5-7 Dereham Road (former Regal Cinema)	Heigham	Public Service, Utility	53
The Willows Lodge, Dereham Road	Heigham	Housing	54
1 Dereham Road (former Barn Tavern)	Heigham	Public House, Brewery	55
Florida Shoe Group/Van Dal Factory, Dibden Road	Sewell	Shop, Office, Factory	56
Drinking Fountain, Earlham Cemetery Earlham Road	Heigham	Public Service, Utility	57
Former Roman Catholic Chapel, Earlham Cemetery Earlham Road	Heigham	Church, Chapel	58
Jewish Chapel, Earlham Cemetery Earlham Road	Heigham	Church, Chapel	59
North Lodge, Earlham Cemetery 51 Bowthorpe Road	Heigham	Public Service, Utility	60
South Lodge, Earlham Cemetery	Heigham	Housing	61
150-168 (even) Earlham Road	Golden Triangle	Housing	62
205-221 (odd) Earlham Road	Heigham	Housing	63
St Thomas Parish Rooms, Earlham Road	Golden Triangle	Church, Chapel	64
St Thomas's Church, Earlham Road	Golden Triangle	Church, Chapel	65
St Albans Vicarage Eleanor Road	Lakenham	Vicarage	66
Gas holder Gas Hill	Thorpe	Gas holder	67
Heath House Public House, 99 Gertrude Road	Sewell	Public House, Brewery	68

Address	Area of City	Type of Building	Page
Alexandra Tavern, Gladstone Street/Stafford Street	Heigham	Public House, Brewery	69
Trafford Arms Public House, 61 Grove Road	Lakenham	Public House, Brewery	70
St Alban's Church, Grove Walk	Lakenham	Church, Chapel	71
Mousehold Pavilion (Zaks Restaurant), Gurney Road	Sewell	Public Service, Utility	72
Hewett School, Hall Road/Cecil Road	Lakenham	School	73
85a, 87-89 Hall Road	Lakenham	Housing	74
Hall Road Business Park, Hall Road Norwich	Lakenham	Civil Defence Control Centre	75
Railway Bridge, Hall Road	Lakenham	Bridge	76
St Mark's Boys' School, Hall Road	Lakenham	School	77
Hanover Road - West Side	Golden Triangle	Housing	78
Laurence Scott 'Gothic Works', Hardy Road	Thorpe	Shop, Office, Factory	79
1 Henley Road	Golden Triangle	Housing	80
Laurence Scott Factory, Kerrison Road	Thorpe	Shop, Office, Factory	81
Ketts Hill Bakery and Ketts Tavern, 25-27 Ketts Hill	Thorpe	Shop, Office, Factory	82
Norwich Prison, Knox Road	Thorpe	Public Service, Utility	83
Estate, Lavengro Road	Thorpe	Housing	84
York Tavern, 1 Leicester Street	Golden Triangle	Public House, Brewery	85
67 Lindley Street	Lakenham	Public House, Brewery	86
106 and 108 Magdalen Road	Sewell	Housing	87
St Paul's Community Hall, Magdalen Road	Sewell	Public Service, Utility	88
The Artichoke, 1 Magdalen Road	Sewell	Public House, Brewery	89
The Dyers Arms Freehouse, 145 Magdalen Road	Sewell	Public House, Brewery	90
The White House, Marionville Road	Sewell	Housing	91
County Hall and County Record Office, Martineau Lane	Lakenham	Shop, Office, Factory	92
Avenue Road School, Milford Road/Caernarvon Road	Golden Triangle	School	93
Norwich Society Local Listing Survey - September 2012		Inc	lex by Roads

Address	Area of City	Type of Building	Page
Bridge over old railway line, Mill Close	Lakenham	Bridge	94
Silver Road Baptist Church, Mousehold Avenue	Thorpe	Church, Chapel	95
Robin Hood Public House, 84 Mousehold Street, St James	Thorpe	Public House, Brewery	96
Coronation House, 11 Nelson Street	Heigham	Housing	97
The Unthank Arms, 149 Newmarket Street	Golden Triangle	Public House, Brewery	98
Garden House Public House, 1 Pembroke Road	Golden Triangle	Public House, Brewery	99
Plumstead Estate	Thorpe	Housing	100
26-38 (even) Plumstead Road	Thorpe	Housing	101
Library, Plumstead Road	Thorpe	Public Service, Utility	102
61-67 (odd) Recreation Road	Golden Triangle	Housing	103
Methodist Church, Rosebery Road	Sewell	Church, Chapel	104
The Lord Rosebery Public House, 94 Rosebery Road	Sewell	Public House, Brewery	105
9-19 (odd) Rowington Road	Lakenham	Housing	106
St Barnabas Church, Russell Street	Heigham	Church, Chapel	107
168 & 168A Silver Road	Sewell	Shop, Office, Factory	108
Baptist Church, 61 Silver Road	Sewell	Church, Chapel	109
85 Silver Road	Sewell	Public Service, Utility	110
Silver Rooms , Silver Road	Sewell	Former Meeting Rooms	111
George White Junior School, Silver Road	Sewell	School	112
St Mary Magdalene, Silver Road	Sewell	Church, Chapel	113
The Cottage Public House, 9 Silver Road	Sewell	Public House, Brewery	114
Former shoe factory, 217/219 corner Silver Road/Sprowston Road	Sewell	Shop, Office, Factory	115
Pavilion, Sloughbottom Park	Mile Cross	Public Service, Utility	116
Bridge over old railway line, Southwell Road	Lakenham	Bridge	117
The Marlborough Arm Public House, 43 Spencer Street	Sewell	Public House, Brewery	118
Norwich Society Local Listing Survey - September 2012			Index by Roads

Address	Area of City	Type of Building	Page
St George's Catholic Church, Sprowston Road	Sewell	Church, Chapel	119
1&3,3a&5,2&4,6&8 St Bartholomews Close	Heigham	House	120
9-19 St James' Close	Thorpe	Housing	121
The Jubilee Tavern Public House, 26 St Leonard's Road	Thorpe	Public House, Brewery	122
Belle Vue Public House, 46 St Phillip's Road	Heigham	Public House, Brewery	123
21 The Avenues	Golden Triangle	Housing	124
Harbour House, 126 Thorpe Road	Thorpe	Shop, Office, Factory	125
Jonathan Scott Hall, Thorpe Road	Thorpe	Shop, Office, Factory	126
Wensum Junior School, Turner Road/Waterworks Road	Heigham	School	127
106-120 (even) Unthank Road	Golden Triangle	Housing	128
124-130 (even) Unthank Road	Golden Triangle	Housing	129
Coach and Horses Public House, 1 Union Street	Golden Triangle	Public House, Brewery	130
Mad Moose Public House, 2 Warwick Street	Golden Triangle	Public House, Brewery	131
Duke of Wellington Public House, 91-93 Waterloo Road	Sewell	Public House, Brewery	132
Eastgate Lodge, Waterworks Road	Heigham	Public Service, Utility	133
Pump House, 1 Waterworks Road	Heigham	Public Service, Utility	134
Pump House, 2 Waterworks Road	Heigham	Public Service, Utility	135

# The Norwich Society's Local List Index by Type of Building

Address	Area of City	Type of Building	Page
Bridge			
Railway Bridge, Hall Road	Lakenham	Bridge	76
Bridge over old railway line, Mill Close	Lakerham	Bridge	94
Bridge over old railway line, Southwell Road	Lakenham	Bridge	117
Church, Chapel			
City Christian Centre, (former Methodist Church) Armes Street	Heigham	Church, Chapel	6
Mile Cross Methodist Church, Aylsham Road	Mile Cross	Church, Chapel	9
Potters House Church, Dereham Road	Heigham	Church, Chapel	51
Former Roman Catholic Chapel, Earlham Cemetery Earlham Road	Heigham	Church, Chapel	58
Jewish Chapel, Earlham Cemetery Earlham Road	Heigham	Church, Chapel	59
St Thomas Parish Rooms, Earlham Road	Golden Triangle	Church, Chapel	64
St Thomas's Church, Earlham Road	Golden Triangle	Church, Chapel	65
St Alban's Church, Grove Walk	Lakerham	Church, Chapel	71
Silver Road Baptist Church, Mousehold Avenue	Thorpe	Church, Chapel	95
Methodist Church, Rosebery Road	Sewel	Church, Chapel	104
St Barnabas Church, Russell Street	Heigham	Church, Chapel	107
Baptist Church, 61 Silver Road	Sewel	Church, Chapel	109
St Mary Magdalene, Silver Road	Sewel	Church, Chapel	113
St George's Catholic Church, Sprowston Road	Sewel	Church, Chapel	119
Civil Defence Control Centre			
Hall Road Business Park, Hall Road Norwich	Lakenham	Civil Defence Control Centre	75
Corner Shop and workshop			
80 and 80A Connaught Road	Heigham	Corner Shop and workshop	44

Norwich Society Local Listing Survey - September 2012

Address	Area of City	Type of Building	Page
Former Meeting Rooms			
Silver Rooms , Silver Road	Sewell	Former Meeting Rooms	111
Gas holder			
Gas holder Gas Hill	Thorpe	Gas holder	67
House			
2 Britannia Road	Thorpe	House	17
4-8 (even) Britannia Road	Thorpe	House	18
1&3,3a&5,2&4,6&8 St Bartholomews Close	Heigham	House	120
Housing			
Arlington House, Arlington Lane	Golden Triangle	Housing	5
Hamlin Court, 230 Aylsham Road	Mile Cross	Housing	8
Cameron House, Britannia Road	Thorpe	Housing	19
21/23 Brunswick Road	Golden Triangle	Housing	21
1-41 (odd) and 4-50 (even) Buxton Road	Mile Cross	Housing	23
2a Buxton Road	Mile Cross	Housing	24
63 Caernarvon Road	Golden Triangle	Housing	25
27-39 (odd) Cecil Road	Lakenham	Housing	27
48-58a (even) Christchurch Road	Golden Triangle	Housing	28
51-59 (odd) Christchurch Road	Golden Triangle	Housing	29
35-43 (odd) City Road	Lakenham	Housing	30
45-85 (odd) City Road	Lakenham	Housing	31
Smithfield Villas,101-105 (odd) City Road	Lakenham	Housing	32
St Mark's Terrace, 30-52 (even) City Road	Lakenham	Housing	33
Tudor House, corner Clarence Road/Lower Clarence Road	Thorpe	Housing	35
55-61 (odd) College Road	Golden Triangle	Housing	36
190-192 College Road	Golden Triangle	Housing	37
197, 199 College Road	Golden Triangle	Housing	38
200/226 (even) College Road	Golden Triangle	Housing	39
Southways, 1A College Road	Golden Triangle	Housing	40

Address	Area of City	Type of Building	Page
Housing			
5 Constitution Opening	Sewell	Housing	46
225 Dereham Road	Heigham	Housing	47
303-319 (odd) Dereham Road	Heigham	Housing	48
Park Cottage, Dereham Road	Heigham	Housing	50
The Willows Lodge, Dereham Road	Heigham	Housing	54
South Lodge, Earlham Cemetery	Heigham	Housing	61
150-168 (even) Earlham Road	Golden Triangle	Housing	62
205-221 (odd) Earlham Road	Heigham	Housing	63
85a, 87-89 Hall Road	Lakenham	Housing	74
Hanover Road - West Side	Golden Triangle	Housing	78
1 Henley Road	Golden Triangle	Housing	80
Estate, Lavengro Road	Thorpe	Housing	84
106 and 108 Magdalen Road	Sewell	Housing	87
The White House, Marionville Road	Sewell	Housing	91
Coronation House, 11 Nelson Street	Heigham	Housing	97
Plumstead Estate	Thorpe	Housing	100
26-38 (even) Plumstead Road	Thorpe	Housing	101
61-67 (odd) Recreation Road	Golden Triangle	Housing	103
9-19 (odd) Rowington Road	Lakenham	Housing	106
9-19 St James' Close	Thorpe	Housing	121
21 The Avenues	Golden Triangle	Housing	124
106-120 (even) Unthank Road	Golden Triangle	Housing	128
124-130 (even) Unthank Road	Golden Triangle	Housing	129
Public House, Brewery			
Bread and Cheese Public House (formerly The Queen Victoria), 111 Adelaide Street	Heigham	Public House, Brewery	1
The Perseverance Public House, 35/37 Adelaide Street	Heigham	Public House, Brewery	2
Edward VII Public House, 63 Aylsham Road	Mile Cross	Public House, Brewery	7
124 Barrack Street	Thorpe	Public House, Brewery	11

Address	Area of City	Type of Building	Page
Public House, Brewery			
Former Steward and Patteson Brewery Office (now QD HQ), Barrack Street/Silver Road	Thorpe	Public House, Brewery	12
The Lollard's Pit, formerly Bridge House Public House, Bishop Bridge Road	Thorpe	Public House, Brewery	13
The Branford Stores Public House, 3 Branford Road,	Sewell	Public House, Brewery	16
West End Retreat Public House, Browne Street	Heigham	Public House, Brewery	20
Former Constitution Public House, 140 Constitution Hill	Sewell	Public House, Brewery	45
Former Queen Charlotte Public House, 286 Dereham Road	Heigham	Public House, Brewery	52
1 Dereham Road (former Barn Tavern)	Heigham	Public House, Brewery	55
Heath House Public House, 99 Gertrude Road	Sewell	Public House, Brewery	68
Alexandra Tavern, Gladstone Street/Stafford Street	Heigham	Public House, Brewery	69
Trafford Arms Public House, 61 Grove Road	Lakenham	Public House, Brewery	70
York Tavern, 1 Leicester Street	Golden Triangle	Public House, Brewery	85
67 Lindley Street	Lakenham	Public House, Brewery	86
The Artichoke, 1 Magdalen Road	Sewell	Public House, Brewery	89
The Dyers Arms Freehouse, 145 Magdalen Road	Sewell	Public House, Brewery	90
Robin Hood Public House, 84 Mousehold Street, St James	Thorpe	Public House, Brewery	96
The Unthank Arms, 149 Newmarket Street	Golden Triangle	Public House, Brewery	98
Garden House Public House, 1 Pembroke Road	Golden Triangle	Public House, Brewery	99
The Lord Rosebery Public House, 94 Rosebery Road	Sewell	Public House, Brewery	105
The Cottage Public House, 9 Silver Road	Sewell	Public House, Brewery	114
The Marlborough Arm Public House, 43 Spencer Street	Sewell	Public House, Brewery	118
The Jubilee Tavern Public House, 26 St Leonard's Road	Thorpe	Public House, Brewery	122
Belle Vue Public House, 46 St Phillip's Road	Heigham	Public House, Brewery	123
Coach and Horses Public House, 1 Union Street	Golden Triangle	Public House, Brewery	130
Mad Moose Public House, 2 Warwick Street	Golden Triangle	Public House, Brewery	131
Duke of Wellington Public House, 91-93 Waterloo Road	Sewell	Public House, Brewery	132
Public Service, Utility			
TA Centre, 325 Aylsham Road	Mile Cross	Public Service, Utility	10
Norwich Community Hospital, Bowthorpe Road	Heigham	Public Service, Utility	14

Address	Area of City	Type of Building	Page
Public Service, Utility			
Woodlands House Nurses Home, Norwich Community Hospital, Bowthorpe Road	Heigham	Public Service, Utility	15
Reservoir Building, City Road/Hall Road AKA Pump House	Lakenham	Public Service, Utility	34
Earlham Library, Colman Road	Golden Triangle	Public Service, Utility	43
5-7 Dereham Road (former Regal Cinema)	Heigham	Public Service, Utility	53
Drinking Fountain, Earlham Cemetery Earlham Road	Heigham	Public Service, Utility	57
North Lodge, Earlham Cemetery 51 Bowthorpe Road	Heigham	Public Service, Utility	60
Mousehold Pavilion (Zaks Restaurant), Gurney Road	Sewell	Public Service, Utility	72
Norwich Prison, Knox Road	Thorpe	Public Service, Utility	83
St Paul's Community Hall, Magdalen Road	Sewell	Public Service, Utility	88
Library, Plumstead Road	Thorpe	Public Service, Utility	102
85 Silver Road	Sewell	Public Service, Utility	110
Pavilion, Sloughbottom Park	Mile Cross	Public Service, Utility	116
Eastgate Lodge, Waterworks Road	Heigham	Public Service, Utility	133
Pump House, 1 Waterworks Road	Heigham	Public Service, Utility	134
Pump House, 2 Waterworks Road	Heigham	Public Service, Utility	135
School			
Angel Road Junior School, Angel Road	Sewell	School	3
Norwich City Sure Start Centre and Angel Road Infant School, Angel Road	Mile Cross	School	4
Magdalen Gates School, Bull Close Road	Sewell	School	22
Colman Infant School Colman Road	Golden triangle	School	42
Notre Dame Preparatory School, 147 Dereham Road	Heigham	School	49
Hewett School, Hall Road/Cecil Road	Lakenham	School	73
St Mark's Boys' School, Hall Road	Lakenham	School	77
Avenue Road School, Milford Road/Caernarvon Road	Golden Triangle	School	93
George White Junior School, Silver Road	Sewell	School	112
Wensum Junior School, Turner Road/Waterworks Road	Heigham	School	127
Shop, Office, Factory			
Bunnett Square, 131 - 139 (odd) and 132 - 148 (even) Colman Road	Golden Triangle	Shop, Office, Factory	41

Address	Area of City	Type of Building	Page
Shop, Office, Factory			
Florida Shoe Group/Van Dal Factory, Dibden Road	Sewell	Shop, Office, Factory	56
Laurence Scott 'Gothic Works', Hardy Road	Thorpe	Shop, Office, Factory	79
Laurence Scott Factory, Kerrison Road	Thorpe	Shop, Office, Factory	81
Ketts Hill Bakery and Ketts Tavern, 25-27 Ketts Hill	Thorpe	Shop, Office, Factory	82
County Hall and County Record Office, Martineau Lane	Lakenham	Shop, Office, Factory	92
168 & 168A Silver Road	Sewell	Shop, Office, Factory	108
Former shoe factory, 217/219 corner Silver Road/Sprowston Road	Sewell	Shop, Office, Factory	115
Harbour House, 126 Thorpe Road	Thorpe	Shop, Office, Factory	125
Jonathan Scott Hall, Thorpe Road	Thorpe	Shop, Office, Factory	126
Sports pavilion			
Cricket Pavilion Carshalton Road	Lakenham	Sports pavilion	26
Vicarage			
St Albans Vicarage Eleanor Road	Lakenham	Vicarage	66

# Norwich Society Local Listing Project Index by Area

Area of City	ID	Address	Type of Building	Score
Golden Triangle	79	Arlington House, Arlington Lane	Housing	9
	82	21/23 Brunswick Road	Housing	8
	329	63 Caernarvon Road	Housing	8
	95	48-58a (even) Christchurch Road	Housing	9
	88	51-59 (odd) Christchurch Road	Housing	8
	144	190-192 College Road	Housing	8
	324	197, 199 College Road	Housing	8
	149	200/226 (even) College Road	Housing	8
	174	55-61 (odd) College Road	Housing	9
	175	Southways, 1A College Road	Housing	8
	133	Bunnett Square, 131 - 139 (odd) and 132 - 148 (even) Colman Road	Shop, Office, Factory	10
	370	Colman Infant School Colman Road	School	9
	132	Earlham Library, Colman Road	Public Service, Utility	11
	146	150-168 (even) Earlham Road	Housing	8
	325	St Thomas Parish Rooms, Earlham Road	Church, Chapel	10
	326	St Thomas's Church, Earlham Road	Church, Chapel	11
	81	Hanover Road - West Side	Housing	8
	96	1 Henley Road	Housing	8
	84	York Tavern, 1 Leicester Street	Public House, Brewery	10

Area of City	ID	Address	Type of Building	Score
Golden Triangle	323	Avenue Road School, Milford Road/Caernarvon Road	School	11
	70	The Unthank Arms, 149 Newmarket Street	Public House, Brewery	11
	328	Garden House Public House, 1 Pembroke Road	Public House, Brewery	10
	145	61-67 (odd) Recreation Road	Housing	8
	143	21 The Avenues	Housing	8
	100	Coach and Horses Public House, 1 Union Street	Public House, Brewery	9
	320	106-120 (even) Unthank Road	Housing	8
	321	124-130 (even) Unthank Road	Housing	8
	170	Mad Moose Public House, 2 Warwick Street	Public House, Brewery	11
Heigham	183	Bread and Cheese Public House (formerly The Queen Victoria), 111 Adelaide Street	Public House, Brewery	10
	184	The Perseverance Public House, 35/37 Adelaide Street	Public House, Brewery	9
	136	City Christian Centre, (former Methodist Church) Armes Street	Church, Chapel	10
	108	Norwich Community Hospital, Bowthorpe Road	Public Service, Utility	8
	107	Woodlands House Nurses Home, Norwich Community Hospital, Bowthorpe Road	Public Service, Utility	10
	130	West End Retreat Public House, Browne Street	Public House, Brewery	9
	373	80 and 80A Connaught Road	Corner Shop and workshop	9
	141	225 Dereham Road	Housing	10
	112	303-319 (odd) Dereham Road	Housing	8
	111	Former Queen Charlotte Public House, 286 Dereham Road	Public House, Brewery	10
	115	Notre Dame Preparatory School, 147 Dereham Road	School	8

Heigham 110 Park Cottage, Dereham Road Housing 8  140 Potters House Church, Dereham Road Church, Chapel 12  109 The Willows Lodge, Dereham Road Housing 8
109 The Willows Lodge, Dereham Road Housing 8
120 1 Dead on Book (former Dear Trees) Bullion Bullion Books (9
129 1 Dereham Road (former Barn Tavern) Public House, Brewery 8
139 5-7 Dereham Road (former Regal Cinema) Public Service, Utility 9
Drinking Fountain, Earlham Cemetery Earlham Public Service, Utility 8 Road
Former Roman Catholic Chapel, Earlham Church, Chapel 10 Cemetery Earlham Road
121 Jewish Chapel, Earlham Cemetery Earlham Road Church, Chapel 10
North Lodge, Earlham Cemetery 51 Bowthorpe Public Service, Utility 8 Road
125 South Lodge, Earlham Cemetery Housing 8
120 205-221 (odd) Earlham Road Housing 8
119 Alexandra Tavern, Gladstone Street/Stafford Public House, Brewery 8 Street
181 Coronation House, 11 Nelson Street Housing 8
154 St Barnabas Church, Russell Street Church, Chapel 11
376 1&3,3a&5,2&4,6&8 St Bartholomews Close House 8
117 Belle Vue Public House, 46 St Phillip's Road Public House, Brewery 8
138 Wensum Junior School, Turner Road/Waterworks School 13 Road
137 Eastgate Lodge, Waterworks Road Public Service, Utility 8
Pump House, 1 Waterworks Road Public Service, Utility 10
Pump House, 2 Waterworks Road Public Service, Utility 9
Lakenham 371 Cricket Pavilion Carshalton Road Sports pavilion 11
362 27-39 (odd) Cecil Road Housing 9

Area of City	ID	Address	Type of Building	Score
Lakenham	22	35-43 (odd) City Road	Housing	8
	21	45-85 (odd) City Road	Housing	8
	42	Smithfield Villas,101-105 (odd) City Road	Housing	8
	45	St Mark's Terrace, 30-52 (even) City Road	Housing	8
	369	Reservoir Building, City Road/Hall Road AKA Pump House	Public Service, Utility	10
	372	St Albans Vicarage Eleanor Road	Vicarage	9
	11	Trafford Arms Public House, 61 Grove Road	Public House, Brewery	9
	37	St Alban's Church, Grove Walk	Church, Chapel	14
	63	Hewett School, Hall Road/Cecil Road	School	11
	33	85a, 87-89 Hall Road	Housing	8
	363	Hall Road Business Park, Hall Road Norwich	Civil Defence Control Centre	9
	52	Railway Bridge, Hall Road	Bridge	10
	34	St Mark's Boys' School, Hall Road	School	10
	10	67 Lindley Street	Public House, Brewery	10
	14	County Hall and County Record Office, Martineau Lane	Shop, Office, Factory	13
	53	Bridge over old railway line, Mill Close	Bridge	10
	32	9-19 (odd) Rowington Road	Housing	8
	54	Bridge over old railway line, Southwell Road	Bridge	10
Mile Cross	353	Norwich City Sure Start Centre and Angel Road Infant School, Angel Road	School	9
	161	Edward VII Public House, 63 Aylsham Road	Public House, Brewery	9
	166	Hamlin Court, 230 Aylsham Road	Housing	10
	153	Mile Cross Methodist Church, Aylsham Road	Church, Chapel	12

Area of City	ID	Address	Type of Building	Score
Mile Cross	155	TA Centre, 325 Aylsham Road	Public Service, Utility	12
	346	1-41 (odd) and 4-50 (even) Buxton Road	Housing	8
	348	2a Buxton Road	Housing	8
	249	Pavilion, Sloughbottom Park	Public Service, Utility	11
Sewell	202	Angel Road Junior School, Angel Road	School	11
	294	The Branford Stores Public House, 3 Branford Road,	Public House, Brewery	9
	295	Magdalen Gates School, Bull Close Road	School	11
	210	Former Constitution Public House, 140 Constitution Hill	Public House, Brewery	11
	211	5 Constitution Opening	Housing	8
	239	Florida Shoe Group/Van Dal Factory, Dibden Road	Shop, Office, Factory	8
	227	Heath House Public House, 99 Gertrude Road	Public House, Brewery	8
	142	Mousehold Pavilion (Zaks Restaurant), Gurney Road	Public Service, Utility	11
	231	106 and 108 Magdalen Road	Housing	9
	229	St Paul's Community Hall, Magdalen Road	Public Service, Utility	8
	228	The Artichoke, 1 Magdalen Road	Public House, Brewery	10
	233	The Dyers Arms Freehouse, 145 Magdalen Road	Public House, Brewery	9
	189	The White House, Marionville Road	Housing	8
	201	Methodist Church, Rosebery Road	Church, Chapel	10
	200	The Lord Rosebery Public House, 94 Rosebery Road	Public House, Brewery	10
	291	168 & 168A Silver Road	Shop, Office, Factory	9
	288	85 Silver Road	Public Service, Utility	9
	364	Baptist Church, 61 Silver Road	Church, Chapel	10

Area of City	ID	Address	Type of Building	Score
Sewell	292	George White Junior School, Silver Road	School	13
	289	Silver Road	Former Meeting Rooms	9
	287	St Mary Magdalene, Silver Road	Church, Chapel	11
	290	The Cottage Public House, 9 Silver Road	Public House, Brewery	9
	235	Former shoe factory, 217/219 corner Silver Road/Sprowston Road	Shop, Office, Factory	9
	293	The Marlborough Arm Public House, 43 Spencer Street	Public House, Brewery	11
	226	St George's Catholic Church, Sprowston Road	Church, Chapel	11
	197	Duke of Wellington Public House, 91-93 Waterloo Road	Public House, Brewery	9
Thorpe	340	124 Barrack Street	Public House, Brewery	8
	361	Former Steward and Patteson Brewery Office (now QD HQ), Barrack Street/Silver Road	Public House, Brewery	11
	278	The Lollard's Pit, formerly Bridge House Public House, Bishop Bridge Road	Public House, Brewery	10
	374	2 Britannia Road	House	8
	375	4-8 (even) Britannia Road	House	8
	285	Cameron House, Britannia Road	Housing	10
	310	Tudor House, corner Clarence Road/Lower Clarence Road	Housing	9
	377	Gas holder Gas Hill	Gas holder	9
	308	Laurence Scott 'Gothic Works', Hardy Road	Shop, Office, Factory	10
	366	Laurence Scott Factory, Kerrison Road	Shop, Office, Factory	11
	279	Ketts Hill Bakery and Ketts Tavern, 25-27 Ketts Hill	Shop, Office, Factory	9
	343	Norwich Prison, Knox Road	Public Service, Utility	12
	337	Estate, Lavengro Road	Housing	9

Area of City	ID	Address	Type of Building	Score
Thorpe	336	Silver Road Baptist Church, Mousehold Avenue	Church, Chapel	10
	334	Robin Hood Public House, 84 Mousehold Street, St James	Public House, Brewery	10
	332	Plumstead Estate	Housing	8
	345	26-38 (even) Plumstead Road	Housing	8
	342	Library, Plumstead Road	Public Service, Utility	10
	338	9-19 St James' Close	Housing	8
	318	The Jubilee Tavern Public House, 26 St Leonard's Road	Public House, Brewery	11
	360	Harbour House, 126 Thorpe Road	Shop, Office, Factory	8
	312	Jonathan Scott Hall, Thorpe Road	Shop, Office, Factory	9

# Bread and Cheese Public House (formerly The Queen Victoria), 111 Adelaide Street

Area of City: Heigham Date of Survey: 24/05/2009 ID: 183

Type of Building: Public House, Brewery Approximate Date of Building: 1854

 Feature
 Building materials
 Description
 Condition

 Walls
 Red brick, painted
 Now painted bright yellow with white trim
 Good

 Roof
 Slate
 Good

Chimney/s

Doors Timber Corner doors blocked -side entrance in small porch extension- retained old Good

Bullards bar sign.

Windows Various, painted timber Originally sash, new replacements. Originally leaded on ground Floor. Some

metal window frames - decorative/ornamental features. Some Bullard glass

inserts (eg Retail, Bar, Wines & Sprits etc)

Porches/gates/path Small area around PH used for Parking/picnic table. Nile Street pedestrianised Good

Any other Comments Popular, well-maintained Public House. Large extension on Nile Street. Flat roof used as extra

drinking area. Ist Licensee 1856. Now Freehouse.

Score Townscape 3 Important e.g.focal point

Score Architecture 1 Typical of period

Score History 2 1840-1914

Score Archaeology 0 No archaeological value

Score Community 2 Importance to local community

Score Condition 2

Total Score 10 Minor alterations or extension that can be reversed without affecting the character of the

building

Description of Building An early example of a corner Public House, still in use after150 years.



Good

### The Perseverance Public House, 35/37 Adelaide Street

Area of City: Heigham Date of Survey: 24/05/2009 ID: 184

Type of Building: Public House, Brewery Approximate Date of Building: 1864

**Building materials** Condition Feature Description Walls Red brick Good Roof Red tiles Hipped Good Chimney/s No chimneys Good Doors Timber Corner doors, main entrance, flanked by windows. Also side entrance with a Good large window to left Windows Painted timber frames Sashes above. Good



Porches/gates/path Small area on two sides used for outside drinking area

Any other Comments Popular corner Public House. Well maintained. First licensee 1864. Damage by bombs 1942.

Little change to outside of building.

Score Townscape 2 Positive Contribution or Group value

Score Architecture 1 Typical of period

Score History 2 1840-1914

Score Archaeology 0 No archaeological value


Score Community 2 Importance to local community

Score Condition 2

Total Score 9 Minor alterations or extension that can be reversed without affecting the character of the

building

Description of Building A thriving smaller corner Public House whose surrounding terraces have been lost.



# **Angel Road Junior School, Angel Road**

Area of City: Sewell Date of Survey: 15/11/2009 ID: 202

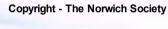
Type of Building: School Approximate Date of Building: 1895

Feature	Building materials	Description	Condition
Walls	Red brick	With some detailing to gables & tower	Good
Roof	Grey slate	Gabled roofs, Ventilators made a feature and painted blue	Good
Chimney/s	Brick	3 stacks, 1 very tall	Good
Doors	Timber, painted & glazed		Good
Windows	Timber, painted	Large windows, some with arched heads & 4 lights 2:8	Good

Good grass playing field & large forecourt

A prominent local school with many large brick buildings. Good red brick boundary walls with

some original iron railings & gates to Angel Road. Main entrance tower is a local landmark.



Good



Score Townscape

Porches/gates/path

Any other Comments

Important e.g.focal point

Score Architecture 2 Good example of period

3

2 Score History 1840-1914

Score Archaeology 0 No archaeological value

Score Community 2 Importance to local community

Score Condition

Minor alterations or extension that can be reversed without affecting the character of the Total Score 11 building

Description of Building Very large multi-pavilioned building. 2 x 2 storey central blocks, single storey classrooms in

separate gabled pavilions. 1950's extension in Roseberry Road, single storey on 3 sides of

playground with glazed verandah.



# Norwich City Sure Start Centre and Angel Road Infant School, Angel Road

Area of City: Mile Cross Date of Survey: 22/10/2010 ID: 353

Type of Building: School Approximate Date of Building: 1954

Feature	<b>Building materials</b>	Description	Condition
Walls	Brick clad steel frame	Flettons? Buff colour, wire cut	Good
Roof	Felt	Flat	
Chimney/s		School has prominent chimney & a tall brick tower	
Doors	Timber, half glazed and painted	Pair of doors with 4 panels over, glazed and two flat panels painted below	Good
Windows	Steel framed	Crittall windows, three large lights with smaller single windows between. Large windows have two lights with 8 panes above and 24 below, set in a projecting concrete surround.	Good

A temporary awning marks the entrance bay to the sure start centre. School has

recessed porch with double doors set in glass brick wall

Any other Comments Designed by Leonard G Hannaford, (1890-1981) City Architect. Infant school set in good grassy

grounds and play area.

Score Townscape 2 Positive Contribution or Group value

Score Architecture 3 Association with well known local architect or unusual design

Score History 0 Post 1945

Score Archaeology 0 No archaeological value

Awning over

entrance

Score Community 2 Importance to local community

Score Condition 2

Porches/gates/path

Total Score 9 Minor alterations or extension that can be reversed without affecting the character of the

building

Description of Building Typical of the new steel-framed modernist school building style emerging in 1950's, cf David

Percival's Hewett School.





Good



# **Arlington House, Arlington Lane**

Area of City: Golden Triangle Date of Survey: 31/12/2008 ID: 79

Type of Building: Housing Approximate Date of Building: 1830- 1884

Feature	Building materials	Description	Condition
Walls	Red brick	Crenellated balcony parapet with diaper pattern terracotta panels over the canted brick bay to central gable	Good
Roof	Grey slate	Pitched, on 2 levels with 1 hipped & 1 gable end.	Good
Chimney/s	Brick	2 stacks, both mid-ridge with 1 on edge of higher ridge.	Good
Doors	Timber panelled & glazed	Doors & windows have brick hood-moulds.	Good
Windows	Timber	Mainly replacements.	Good



Any other Comments The 1830 house was gradually extended throughout the 19th Century with the conservatory,

now lost, as the last Phase. Probably the earliest house in the road. Very impressive

Score Townscape 2 Positive Contribution or Group value

Score Architecture 2 Good example of period

Score History 3 Pre1840

Score Archaeology 0 No archaeological value

Score Community 0 No importance

Score Condition 2

Total Score 9 Minor alterations or extension that can be reversed without affecting the character of the

building

**Description of Building** 



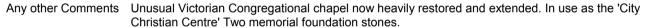


# City Christian Centre, (former Methodist Church) Armes Street

Area of City: Heigham Date of Survey: 27/05/2009 ID: 136

Type of Building: Church, Chapel Approximate Date of Building: 1878

Feature	Building materials	Description	Condition
Walls	Buff brick	Concrete plinth - Flemish bond. 5 columns with decorated capitals. Ornamental deep eaves.	Fair
Roof	Grey slates	Copper sheeting on spire and porch roof	Good
Chimney/s	-		
Doors	Timber	Modern pair of light brown 'mahogany' doors to porch. Original doors to chapel inside porch. Brass handles on exterior.	Good
Windows	Wooden	Dresses brick surrounds. Two square lights in each window surrounding 18 small rectangular panes, plus beading.	Fair
Porches/gates/path	Buff brick	Tall, thin tower and steeple above porch. Single bell beneath small copper spire with cross above	Good



Score Townscape 3 Important e.g.focal point
Score Architecture 2 Good example of period

Score History 2 1840-1914

Score Archaeology 0 No archaeological value

Score Community 2 Importance to local community

Score Condition 1

Total Score 10 Extensions are significant but principal part of building remains unaltered

Description of Building This chapel marks the corner of Armes Street & Nelson Street. Its tower is a landmark in the surrounding streets of smaller red brick terraced housing.





## **Edward VII Public House, 63 Aylsham Road**

Area of City: Mile Cross Date of Survey: 23/06/2009 ID: 161

Type of Building: Public House, Brewery Approximate Date of Building: 1902

FeatureBuilding materialsDescriptionConditionWallsRed brick ground floor,1902 - Arts and Crafts style pub, striking white and black timber framing onGood

Floor

Roof red tiles Large roof with large front gable. Ornate glazed ridge tiles Good

upper floor, jettied.

Chimney/s Two brick stacks Front small chimney in front roof near edge of roof, one at back. Fair

Doors Timber and glass Modern front entrance Fair

Windows Painted timber Modern on ground floor, oriel bay window on top floor Fair

Porches/gates/path Forecourt brick weave Fair

Any other Comments

Score Townscape 2 Positive Contribution or Group value

white painted brick 1st

Score Architecture 2 Good example of period

Score History 2 1840-1914

Score Archaeology 0 No archaeological value

Score Community 2 Importance to local community

Score Condition 1

Total Score 9 Extensions are significant but principal part of building remains unaltered

Description of Building A prominent Road House pub in mock-Tudor style.





### Hamlin Court, 230 Aylsham Road

Area of City: Mile Cross Date of Survey: 09/08/2009 ID: 166

Type of Building: Housing Approximate Date of Building: Early19th century

Feature Building materials Description

Walls Red brick 3 storey

Roof Grey slates Low pitch, hipped ends

Chimney/s Brick 2 stacks

Doors Painted timber with 2 beneath single pediment

glazed upper panels

Windows Sash 2nd floor windows (to attics) small & square

Porches/gates/path Steps with railings up to doors

Any other Comments 
Interesting and attractive 3 storey Georgian house in spacious grassy area - now flats in quite

good condition.1884 map shows this as Old Parsonage

Score Townscape 2 Positive Contribution or Group value

Score Architecture 3 Association with well known local architect or unusual design

Score History 3 Pre1840

Score Archaeology 0 No archaeological value

Score Community 0 No importance

Score Condition 2

Total Score 10 Minor alterations or extension that can be reversed without affecting the character of the

building

Description of Building An early 19th Century house, well proportioned.



Good



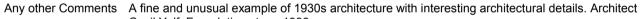


# Mile Cross Methodist Church, Aylsham Road

Area of City: Mile Cross Date of Survey: 16/06/2009 ID: 153

Type of Building: Church, Chapel Approximate Date of Building: 1933

Feature	Building materials	Description	Condition
Walls	Red brick, stone	Red brick stepped gables with stone capping. Herringbone brickwork below side windows. Course of vertical brickwork under eaves.	Good
Roof	Tiles	Small tiles with lead flashing.	Good
Chimney/s	(Spire) Brick tile, wood, copper	On gable end. Ventilated spire on apex of roof - copper cladding. Hanging tiles at base	Good
Doors	Timber	Panelled with round/square panels. Stepped gable above with stone keystone	Good
Windows	N side timber, S side UPVC	Round headed with triple brick arches above. Leaded panes. W front, large round-headed window above door with two at side of door. Roundel above surrounded by stone star.	Fair
Porches/gates/path	Brick with stone dressing	Full width of west front. Decorative herringbone brickwork above windows.	Good



Cecil Yelf. Foundation stone 1933.

Score Townscape 3 Important e.g.focal point

Score Architecture 3 Association with well known local architect or unusual design

Score History 1 1914-1945

Score Archaeology 0 No archaeological value

Score Community 2 Importance to local community

Score Condition 3

Total Score 12 Original condition

Description of Building This church is a prominent local landmark as well as a valuable community resource.





# **TA Centre, 325 Aylsham Road**

Area of City: Mile Cross Date of Survey: 16/06/2009 ID: 155

Type of Building: Public Service, Utility Approximate Date of Building: 1939

,,	•	•	
Feature	Building materials	Description	Condition
Walls	Brick (flettons)	Red brick with some brick quoins	Good
Roof	Probably asphalted concrete	Flat roof with cast iron rainwater pipes with decorative hoppers.	Good
Chimney/s	Brick	Red brick with original pots	Good
Doors	Timber	Front - timber door surrounded with triangular pediment and dentil course below. 2 columns and fan light above. All set in stone central panel with curved parapet above and scrolled decorations.	Good
Windows	Timber	Sash	Good
Porches/gates/path	Brick	Side and main entrance - bowed porch with window and small railed balcony above. Concrete Officers' TA crest (Ubique etc)	Good



Any other Comments Extensive workshop/storage buildings behind. High security fencing added round site in 1960s.

Score Townscape 3 Important e.g.focal point

Score Architecture 3 Association with well known local architect or unusual design

Score History 1 1914-1945

Score Archaeology 0 No archaeological value

Score Community 2 Importance to local community

Score Condition 3

Total Score 12 Original condition

Description of Building Purpose-built TA building designed in 1939 by Cecil Upcher. In original condition and

maintained to high military standards.



#### 124 Barrack Street

Area of City: Thorpe Date of Survey: 10/10/2010 ID: 340

Type of Building: Public House, Brewery Approximate Date of Building: Pre 1840

Feature	Building materials	Description	Condition
Walls	Brick	Red brick, parapet wall to front, two large two-storeyed bays, curved single-storey infill between forming entrance hall - built of very narrow bricks.	Good
Roof	Pantiles	Black tiles	Good
Chimney/s	Brick stacks	Two stacks, one each end, with unusual large louvred pots.	Good
Doors	Timber	Curved 'porch' entrance has three floor to ceiling openings - central opens as front door. Another door to side of building.	Good
Windows	Timber	Sash windows to ground and first floor bays. Three arched windows/door in	Good

Brick built, probably as an extension.



Porches/gates/path

Any other Comments Unusual building with original cast iron downpipes. It is considerably older than it appears.

curved infill porch.

Formerly the Sportsman PH which was originally opposite. The licence was transferred 11.05.37. The 1938 photograph shows the curved entrance unglazed, but an obvious addition

perhaps when the licence was transferred?

Score Townscape Positive Contribution or Group value

Score Architecture Good example of period

Large entrance

porch

Score History 3 Pre1840


Score Archaeology No archaeological value

Score Community No importance

Score Condition 1

Extensions are significant but principal part of building remains unaltered **Total Score** 

Description of Building Originally a private house, this became one of the eleven public houses in this street.



## Former Steward and Patteson Brewery Office (now QD HQ), Barrack Street/Silver Roa

Area of City: Thorpe Date of Survey: 10/02/2011 ID: 361

Type of Building: Public House, Brewery Approximate Date of Building: 1928

 Feature
 Building materials
 Description
 Condition

 Walls
 Red brick
 Good

 Roof
 Slate
 Mansard
 Good

 Chimney/s
 Brick/terracotta
 Six brick stacks with terracotta pots
 Good

Doors Heavy timber door

Windows Reconstituted stone Generally 4 X light, some 6 X light, one 8 X light. Magnificent curved oriel Good

window dressings and window on E corner with stone dentil decoration above

mullions.

#### Porches/gates/path

Any other Comments Stone arch above main door to side of building with datestone 1828 above. Original cast iron

hoppers and down pipes. Two shaped cast iron gateposts. Nicely cobbled courtyard within. Interior viewed previously with Norwich Society - high quality staircases, doors with etched

glass panels, glass dome above stairwell, good plasterwork, mosaic floors.

The building has also been used in the past by the Federation of Small Businesses or similar

organisation.

Score Townscape 2 Positive Contribution or Group value

Score Architecture 3 Association with well known local architect or unusual design

Score History 1 1914-1945

Score Archaeology 0 No archaeological value

Score Community 2 Importance to local community


Score Condition 3

Total Score 11 Original condition

Description of Building Prominent corner building from the early 20th Century important for the industrial history of

the city.





### The Lollard's Pit, formerly Bridge House Public House, Bishop Bridge Road

Area of City: Thorpe Date of Survey: 17/01/2010 ID: 278

Type of Building: Public House, Brewery Approximate Date of Building: 1914

Feature Building materials Description Condition

Walls White painted brick In good condition Good

Roof Norfolk pantiles Gabled

Chimney/s Red brick Unusually tall chimney pots projecting at first floor from gable One set on ridge. Good

Doors Timber Canopy and console brackets on posts

Windows Timber mullioned 3 or 4 light casements each with leaded lights

Porches/gates/path

Any other Comments Site of Lollards Pit (see blue plague) Formerly the Kings Arms, may contain elements of an

earlier building.

Now listed by English Heritage,

Score Townscape 3 Important e.g.focal point

Score Architecture 1 Typical of period

Score History 2 1840-1914

Score Archaeology 0 No archaeological value

Score Community 2 Importance to local community

Score Condition 2

Total Score 10 Minor alterations or extension that can be reversed without affecting the character of the

building

Description of Building A prominent early 20th Century Public House, in Mock-Tudor style.





# Norwich Community Hospital, Bowthorpe Road

Area of City: Heigham Date of Survey: 26/04/2009 ID: 108

Type of Building: Public Service, Utility Approximate Date of Building: 1911

Feature	<b>Building materials</b>	Description	Condition
Walls	Red brick	Tall 3-storey blocks only visible from a distance. Terracotta stringcourse between storeys	Not given
Roof	Red tile	Hipped and dormered in part, with original wrought iron rainwater goods	Not given
Chimney/s	Red brick	One remaining	Not given

Doors Not visible

Windows Some wood Some original 6 X 6 sashes on side wall. Most upvc or modern metal Not given

replacements

Porches/gates/path Not visible

Any other Comments 
Original wrought iron balcony visible.

Score Townscape 1 Minor Significance

Score Architecture 2 Good example of period

Score History 2 1840-1914

Score Archaeology 0 No archaeological value

Score Community 2 Importance to local community

Score Condition 1

Total Score 8 Extensions are significant but principal part of building remains unaltered

Description of Building On the site of former workhouse, now lost. Probably the new infirmary erected in 1911 which

provided for 215 patients.



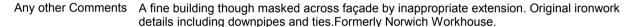


### Woodlands House Nurses Home, Norwich Community Hospital, Bowthorpe Road

Area of City: Heigham Date of Survey: 26/04/2009 ID: 107

Type of Building: Public Service, Utility Approximate Date of Building: 1903

Feature	Building materials	Description	Condition
Walls	Red brick	2 storey with decorative terracotta gable, tops, finial and name plaque.	Good
Roof	Red tile	4 gables to front, protruding four long back range	Good
Chimney/s	Brick	3 tall stacks in slope of roof	Good
Doors	Timber	Original polished wood, with very fine etched glass panels in main door (Floreat Norvicum). Excellent doorcase	Good
Windows	Timber	Original sash windows first floor and part ground floor,6:2	Good
Porches/gates/path	Terracotta	Arched brick recess with keystone in main entrance arch. Broken pediment, elaborately decorated in side entrance	Good



Score Townscape 1 Minor Significance

Score Architecture 3 Association with well known local architect or unusual design

Score History 2 1840-1914

Score Archaeology 0 No archaeological value

Score Community 2 Importance to local community

Score Condition 2

Total Score 10 Minor alterations or extension that can be reversed without affecting the character of the

building

Description of Building A well designed building with good stone & terracotta details.





# The Branford Stores Public House, 3 Branford Road,

Area of City: Sewell Date of Survey: 15/04/2010 ID: 294

Type of Building: Public House, Brewery Approximate Date of Building: 1880 - 1910

Feature	<b>Building materials</b>	Description	Condition
Walls	Red brick render and close studding	Flemish bond with close studding to the 2 gables. Decorative brick string courses, now painted black.	Good
Roof	Red pantiles	Roof has sprocketed eaves and gables with painted barge boatds. Decorative clay ridge tiles.	Good
Chimney/s	Red brick	Large and decorative- moulded brick capping and string course and vertical rib detail. 4 buff pots	Good
Doors	Glass and painted timber	Glazed above, panelled below with rubbed brick arch and keystone over and wide timber frame	Good
Windows	painted timber	Mullion and transom, 3:3 lights white painted	Good

Any other Comments A prominent corner Public House in a quiet back street. Arts and crafts style makes this quite

Unattractive surround

distinctive amongst small plain terraces. A local landmark.

Score Townscape 3 Important e.g.focal point

Tarmac

Score Architecture 2 Good example of period

Score History 2 1840-1914

Score Archaeology 0 No archaeological value

Score Community 2 Importance to local community

Score Condition 2

Porches/gates/path

Total Score 11 Minor alterations or extension that can be reversed without affecting the character of the

building

Description of Building





Fair

### 2 Britannia Road

Area of City: Thorpe Date of Survey: 21/12/2011 ID: 374

Type of Building: House Approximate Date of Building: Late 19th Century

Feature Building materials Description Condition

Walls Red brick with rendered and timber framed upper and timber framed upper arrow panels with arched heads and a diapered frieze below eaves.

storey

Roof Red pantiles Wing has hipped roof, bay has gabled dormer with bargeboard and finial. Good

Decorative ridge tiles

Chimney/s

Doors Timber and glass Door is recessed behind a brick arched porch. Upper panel and fan-light glazed Good

Windows Timber Sashes either 6:2 or 8:2. Dormer has Palladian window (UPVC) with radiating Good framing on the gable over. Ist floor bay has fine original timber columns at

splays and a flat lead roof

Porches/gates/path Concrete path No definition to the boundary

Any other Comments This once fine house has been sub-divided into flats. The exuberant framing to the first floor

walls is notable.

Score Townscape 2 Positive Contribution or Group value

Score Architecture 2 Good example of period

Score History 2 1840-1914

Score Archaeology 0 No archaeological value

Score Community 0 No importance

Score Condition 2

Total Score 8 Minor alterations or extension that can be reversed without affecting the character of the

building

Description of Building This building succesfully terminates the terrace. It is a good example of its period





### 4-8 (even) Britannia Road

Area of City: Thorpe Date of Survey: 21/12/2011 ID: 375

Type of Building: House Approximate Date of Building: Late 19th Century

Feature	Building materials	Description	Condition
Walls	Painted peble-dash over	Upper storeys have timber framed (strap-work) panels (Nos.2 & 6) over a brick	Good
	red brick	ground floor. Each have 2 storey projecting bays under gabled roofs with barge	

boards and finials

Roof Red clay pantiles Pitched with decorative ridge tiles Good

Chimney/s Red brick Square single stacks on ridge, shared, with recessed brick panels and Good

oversailing courses, 8 pots

Doors Timber and glass Original glazed and panelled front doors, fanlights over Good

Windows Timber First floor windows (sash, 1:1) are flanked by narrow strap-work Good

panels(No.4)Nos.4 & 8 have panelled gables.Ground floor bays have 6 light windows with a wide central arch-headed window flanked by pairs of narrower

lights with 4 paned opening casements over

Porches/gates/path Recessed front Pairs of lean-to porches have decorative timber panels below eaves with either

doors corbel brackets or posts supporting the plain-tiled roofs

Any other Comments A well preserved terrace of late Victorian style, distinguished by good joinery to its windows and

porches

Score Townscape 2 Positive Contribution or Group value

Score Architecture 2 Good example of period

Score History 2 1840-1914

Score Archaeology 0 No archaeological value

Score Community 0 No importance

Score Condition 2

Total Score 8 Minor alterations or extension that can be reversed without affecting the character of the

building

Description of Building





### Cameron House, Britannia Road

Area of City: Thorpe Date of Survey: 04/04/2010 ID: 285

Type of Building: Housing Approximate Date of Building: 1887

 Feature
 Building materials
 Description
 Condition

 Walls
 Red brick
 Good

 Roof
 Red tiles
 Good

 Chimney/s
 Innumerable stacks
 All chimneys very substantial
 Good

Doors 2 Centre door has large window above it, and there is another door in the next

wing

Windows Timber, painted Sash with small panes

Porches/gates/path Iron railings on Good brick walls and iron

gates

Any other Comments Large house next to barracks presumably built for officers' accommodation. Still in use and

kept in good condition.

Score Townscape 2 Positive Contribution or Group value

Score Architecture 3 Association with well known local architect or unusual design

Score History 2 1840-1914

Score Archaeology 0 No archaeological value

Score Community 0 No importance

Score Condition 3

Total Score 10 Original condition

**Description of Building** 





### West End Retreat Public House, Browne Street

Area of City: Heigham Date of Survey: 02/06/2009 ID: 130

Type of Building: Public House, Brewery Approximate Date of Building: 1860s

Feature	Building materials	Description	Condition
Walls	Brick	Red brick, rendered on front with parapet	Fair
Roof	Blue pantiles		Fair
Chimney/s	Brick	2 stacks,1 at each gable	Fair
Doors	Timber		Fair
Windows	Timber	Sashes original 6:6, at rear upvc replacements. Bullard sign in stained glass at front	Fair



#### Porches/gates/path

Any other Comments Large garden attached which had been a bowling green. Permission has been given for flats on

most of it.

Score Townscape 2 Positive Contribution or Group value

Score Architecture 1 Typical of period

Score History 2 1840-1914

Score Archaeology 0 No archaeological value

Score Community 2 Importance to local community

Score Condition 2

Total Score 9 Minor alterations or extension that can be reversed without affecting the character of the

building

Description of Building An older detached back street Public House.



### 21/23 Brunswick Road

Area of City: Golden Triangle Date of Survey: 11/01/2009 ID: 82

Type of Building: Housing Approximate Date of Building: 1903 (date stone)

Feature Building materials Description Condition

Walls Red brick Art deco, three different frieze patterns at eaves and above first floor windows Fair

Roof Grey pantile Small parapet at edge tesselated raised bricks on ridge

Chimney/s Brick One on ridge and one at end of ridge

Doors Timber & glazed One with stained glass, The other a plain replacement

Windows Timber sash Balcony over bay window has balustrade

Porches/gates/path

Any other Comments Terrace. Very interesting pair of houses, condition not good. Initials of architect and date, built

by Harry Barnes a local builder, who also designed street furniture eg. Railings and drain

covers: Harry Barnes Sanitaryware.

Score Townscape 2 Positive Contribution or Group value

Score Architecture 2 Good example of period

Score History 2 1840-1914

Score Archaeology 0 No archaeological value

Score Community 0 No importance

Score Condition 2

Total Score 8 Minor alterations or extension that can be reversed without affecting the character of the

building

Description of Building Their terracotta friezes & balustrades distinguish this pair of houses.





# Magdalen Gates School, Bull Close Road

Area of City: Sewell Date of Survey: 15/04/2010 ID: 295

Type of Building: School Approximate Date of Building: 1888

Feature	<b>Building materials</b>	Description	Condition
Walls	Red brick	Good detailing: stepped bricks to gablets and decorative chequerboard effect to small gables. Elaborate central tower with date and name plaque.	Good
Roof	Grey slate and red clay hips	Hipped with gablets and small gables, decorative ridge tiles and finials	Good
Chimney/s	Red brick	Rebuilt tall chimney (boiler?)	Good
Doors	Timber, painted and glass	Upper panels glazed, timber below.	Good
Windows	Painted timber	Mainly 4:4 sashes	Good
Porches/gates/path	Tarmac and iron railings	Good original railings and walls surrounding school yard	Good



Score Townscape 3 Important e.g.focal point
Score Architecture 2 Good example of period

Score History 2 1840-1914

Score Archaeology 0 No archaeological value


Score Community 2 Importance to local community

Score Condition 2

Total Score 11 Minor alterations or extension that can be reversed without affecting the character of the

building

Description of Building A large and well-built school in a prominent position.



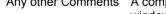


# 1-41 (odd) and 4-50 (even) Buxton Road

Area of City: Mile Cross Date of Survey: 20/10/2010 ID: 346

Approximate Date of Building: 1885 - 1895 Type of Building: Housing

Feature	Building materials	Description	Condition
Walls	Brick	Red brick with canted brick bays with moulded brick details; dentils with egg and dart below. Stepped brick string over windows	Good
Roof	Red flat pan tiles	Pitched pantiled roofs, stepped down the hill towards Angel Road. Sprocketed eaves below fascia.	Good
Chimney/s	Brick	Plain red brick with oversailing courses and red clay pots.	Good
Doors	Painted timber and small glazed panels over	Many original, some with stained glass in upper panels.	Good
Windows	Painted timber sash replacement casement or replacement upvc	4,8,11,12,13,15,21,29, 34,36,38,44,41 original 2:1 sashes.1,2,6,9,10,14,16,17,19,20,23,30,33,35,46,48 have replacement windows;3,5,7,18, 22,24,25,26,27,28,31,32,37,39,40,42 and 50 have new bays and windows.	Fair
Porches/gates/path	Blue stable bricks. Black and red quarry tiles	Many original paths (diaper pattern quarries) and alleyways with original walls and pavings e.g. between 21 and 22.	Fair



Any other Comments A complete street of terraced houses (except 43-49 below). Although many of the original bay windows have been re-roofed, the street still retains its authenticity. The remaining intact houses are good examples of the period. The street has a value as a whole. Nos. 43,35,37 and 49 are re-built - (bomb damaged).

Score Townscape Positive Contribution or Group value

Score Architecture Good example of period

2 1840-1914 Score History

Score Archaeology 0 No archaeological value

Score Community No importance

Score Condition 2

Minor alterations or extension that can be reversed without affecting the character of the Total Score

building

Description of Building



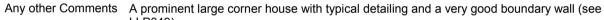


### 2a Buxton Road

Area of City: Mile Cross Date of Survey: 22/10/2010 ID: 348

Type of Building: Housing Approximate Date of Building: 1820 - 90

Feature	<b>Building materials</b>	Description	Condition
Walls	Brick	Flemish bond, brick string and moulded bricks to pediment to projecting bay over porch and segmental arch and moulded capitals	Good
Roof	Slate	Hipped and gabled to bay.	Fair
Chimney/s	Brick	Two large square with oversailing courses and four red clay pots (1 taken down)	Good
Doors	Timber and glazed panels	Painted and obscured glass in upper panes. Original	Good
Windows	Sash, timber	3:3 sashes, original with flat arches over	Fair
Porches/gates/path		Good flint and brick wall with knapped and coursed flint panels and saddle back copings	Good



LLP349)

Score Townscape 2 Positive Contribution or Group value

Score Architecture 1 Typical of period

Score History 2 1840-1914


Score Archaeology 0 No archaeological value

Score Community 0 No importance

Score Condition 3

Total Score 8 Original condition

Description of Building





### 63 Caernarvon Road

Area of City: Golden Triangle Date of Survey: 05/07/2010 ID: 329

Type of Building: Housing Approximate Date of Building: c1880

Feature Building materials Description Condition

Walls Brick Painted blue

Roof Modern pantiles Hip

Chimney/s 2 stacks,3 pots - one red one white brick - joined

Doors Timber Semicircular glass fanlight above. Garage door in annex

Windows Timber Sash in main house. Annex 3 pointed arch windows with dentil rubbed brick

decoration above each.

Porches/gates/path

Any other Comments This is a former Victorian detached house with Chapel which was a Convent until 1920. The

Chapel has been converted to a garage.

Score Townscape 2 Positive Contribution or Group value

Score Architecture 2 Good example of period

Score History 2 1840-1914

Score Archaeology 0 No archaeological value

Score Community 0 No importance

Score Condition 2

Total Score 8 Minor alterations or extension that can be reversed without affecting the character of the

building

Description of Building A double fronted house in a street of mainly smaller terraced houses, sited on the top of the

hill at the end of Denbigh Road







### **Cricket Pavilion Carshalton Road**

Area of City: Lakenham Date of Survey: 30/11/2011 ID: 371

Type of Building: Sports pavilion Approximate Date of Building: 1920?

FeatureBuilding materialsDescriptionConditionWallsBrickWhite painted. Building is H plan with wings at either end.Basically sound

Roof Thatch Step pitch with overhanging eaves Poor, mossy

Chimney/s N/A

Doors Not visible Boarded up/shuttered

Windows ? Timber One uncovered appears to be rustic casement style appeared sound

Porches/gates/path Iron gates, brick 3 pairs gates, 1 pair wide for vehicle entrance. 4 posts. Fine metal plaque with

gate posts gilded lettering: J&JC (J & J Colman)

Any other Comments Back view from Carshalton Road is depressing with brick sheds blocking view. Front facing the cricket pitch is classic, with balcony between wings and clock as an 'eye' in the thatch, and

large windows from which to observe play. Terrace has curved steps down to field.

Score Townscape 3 Important e.g.focal point

Score Architecture 2 Good example of period

Score History 1 1914-1945

Score Archaeology 0 No archaeological value

Score Community 4 Significant event or use

Score Condition 1

Total Score 11 Extensions are significant but principal part of building remains unaltered

Description of Building The pavilion overlooks the cricket ground where where Norfolk County cricket was first played

in 1827 and continued for 170 years.





## 27-39 (odd) Cecil Road

Tudor features:

Area of City: Lakenham Date of Survey: 27/02/2011 Type of Building: Housing Approximate Date of Building: Early to mid 20th century Condition **Feature** 

**Building materials** Description Walls Red brick with Mock Brickwork mainly Flemish bond, black painted timber framing and white render, Excellent

across the whole terrace

Roof Plain red tiles Excellent Gabled roof with dormers. Dormers alternating in style across terrace - 4 with

projecting gables, three plain rectangular gables.

Excellent Chimney/s Brick with red clay pots Large stacks, presumably shared between adjoining properties

Doors Timber - painted Typical of period for this standard of house. **Excellent** 

Timber and glass Excellent Windows Mostly large plain lights with white-painted timber frames (all appear to be

original).

The unusual curved bays at ground level - each contains many small, tinted, oval leaded lights, framed by a series of small rectangular ones. Each of the curved sections of the bay is flanked by large plain lights with smaller windows

patterns vary across the group to create a symmetrical effect when viewed

ID: 362

over with the same leaded lights.

Porches: Red brick Porches/gates/path Porches are recessed into the front wall of house. Excellent

No gates: front garden area given over to parking

with white painted stone lintels and mouldings under

lintels

Any other Comments Number 27 is larger, it may have been lived in by Colman familly who may have commissioned

the block.

Score Townscape 2 Positive Contribution or Group value

Score Architecture 3 Association with well known local architect or unusual design

Score History 1914-1945

Score Archaeology No archaeological value

Score Community No importance

Score Condition 3

Original condition **Total Score** 

Description of Building This is a very unusual and distinctive terrace of 7 houses, in their original condition. The

curved, leaded bay windows distinguish the group, unique in Norwich.





### 48-58a (even) Christchurch Road

Area of City: Golden Triangle Date of Survey: 14/02/2009 ID: 95

Type of Building: Housing Approximate Date of Building: 1906/7

Feature Building materials Description Core

Walls Red brick/pebble dash, 50 painted dark terracotta, 52 red brick, 58a (corner) mainly white pebbledash, ground floor - white painted stucco

Table 1. Secription Core

No 48 pebble dash, 50 painted dark terracotta, 52 red brick, 58a (corner) mainly white pebbledash, ground floor - white painted stucco

Roof Red tiles All houses have gables with close studding. No 58a black barge board infill on

front/side large gables

Chimney/s Mainly red brick

Doors Timber with glass panels Original stained glass in Nos.48 and 52

Windows Timber casements four casements to each bay with square over rectangle; some original. 2 storey

bays project under gables with close studding. Three (54/56/58) have small

balconies

Porches/gates/path 54-58 have recessed brick porches under wide arches; 48 - 52 have the doors

flush with the arched entrances

Any other Comments 7 Terraced houses. Same builder/architects as 60 - 68 Christchurch? (Postle and Webster,

Redwell Street).

Score Townscape 2 Positive Contribution or Group value

Score Architecture 2 Good example of period

Score History 2 1840-1914

Score Archaeology 0 No archaeological value

Score Community 0 No importance

Score Condition 3

**Total Score** 


Original condition

Description of Building The terrace appears to have been planned as a group, where the difference arose because

one builder was responsible for 54-58, probably the earlier block, which turns the corner with

an entrance onto Henley Road, followed by Nos. 48-52.





### 51-59 (odd) Christchurch Road

Area of City: Golden Triangle Date of Survey: 22/02/2009 ID: 88

Type of Building: Housing Approximate Date of Building: c1890

Feature Building materials Description

Walls Brick Red brick with egg & dart moulding on dentils

Roof Slate

Chimney/s Brick 3 on ridge, 1 on roof

Doors Timber, with glass panels

Windows Timber Sash 1:1, with bays alternately hipped & gabled

Porches/gates/path Deep porches with implied brick piers & decorative pediments

Any other Comments

Score Townscape 2 Positive Contribution or Group value

Score Architecture 2 Good example of period

Score History 2 1840-1914

Score Archaeology 0 No archaeological value

Score Community 0 No importance

Score Condition 2

Total Score 8 Minor alterations or extension that can be reversed without affecting the character of the

building

Description of Building The terrace was designed to fill the block between Mornington & Muriel roads, stepped to rise

slightly in three blocks from No. 51 and with houses at each end which 'round off' the block.

#### Condition

Variable from house to house but gen good.

Variable from house to house but generally good.



### 35-43 (odd) City Road

Area of City: Lakenham Date of Survey: 15/07/2008 ID: 22

Type of Building: Housing Approximate Date of Building: 1910

Feature Building materials Description Condition

Walls Red brick, render above Except for larger house with dormer, all red brick & half timbered gable.

Roof Slate 2 later rooflights

Chimney/s Rendered 4 on ridges, 2 taller on roof slopes

Doors Timber with glazed panels

Windows Painted timber 1st floor sash has large square framed by smaller vertical and leaded

(originally) lights above

Porches/gates/path

Tiled porch above ground floor bays & doorways.

Any other Comments

Score Townscape 2 Positive Contribution or Group value

Score Architecture 2 Good example of period

Score History 2 1840-1914

Score Archaeology 0 No archaeological value

Score Community 0 No importance

Score Condition 2

Total Score 8 Minor alterations or extension that can be reversed without affecting the character of the

building

Description of Building A group of 6 Edwardian houses notable for breaking the symmetry associated with earlier

terraces, setting the 2 larger houses with the prominent gables asymmetrically.





### 45-85 (odd) City Road

Area of City: Lakenham ID: 21 Date of Survey: 15/07/2008

Type of Building: Housing Approximate Date of Building: 1896

**Building materials** Description

Walls Red brick Decorative cornice & terracotta panels between floors.

Roof Slate

Chimney/s Brick On ridge, oversailing courses & multiple clay pots

Doors Timber, glass

Windows Painted timber Sashes, arched heads, 2 storey bays, brick.

Porches/gates/path

Feature

Roundel, possibly of Gladstone's head in end gable onto Corton Road. Very solid panelled brick Any other Comments

Score Townscape 2 Positive Contribution or Group value

Score Architecture 2 Good example of period

2 Score History 1840-1914

Score Archaeology 0 No archaeological value

Score Community No importance

Score Condition

Minor alterations or extension that can be reversed without affecting the character of the **Total Score** 8

building

Description of Building An extremely well- built late Victorian terrace, with typically symmetrical pairs of bays & large

shared chimney stacks.

Condition





### Smithfield Villas, 101-105 (odd) City Road

Area of City: Lakenham Date of Survey: 12/06/2008 ID: 42

Type of Building: Housing Approximate Date of Building: 1899

Feature Building materials Description Condition

Walls Red brick, now painted Dutch gables to front & one to side.

red & white

Slate

Chimney/s Brick 2 on ridge, 1 behind

Doors Timber with glass panels Modern replacements

Windows Painted timber sashes 105 has original 6:1 sash set in elegant brick frames with curved pediments in

centre & outer projecting bays

Porches/gates/path Recessed under brick arches with triangular pediments

Any other Comments

Roof

Score Townscape 2 Positive Contribution or Group value

Score Architecture 2 Good example of period

Score History 2 1840-1914

Score Archaeology 0 No archaeological value

Score Community 0 No importance

Score Condition 2

Total Score 8 Minor alterations or extension that can be reversed without affecting the character of the

building

Description of Building A striking block, whose large central decorative gable is handled with assured decorative

brickwork, echoing the projecting bays at each end, & in the curved tops to the 2 single storey

bays flanking the double entrance.



# St Mark's Terrace, 30-52 (even) City Road

Area of City: Lakenham Date of Survey: 16/06/2008 ID: 45

Type of Building: Housing Approximate Date of Building: late 1880's

Feature Building materials Description Condition

Walls Red brick Ornamental terracotta panels, egg & dart mouldings on brick dentils

Roof Slate

Chimney/s Brick On ridge

Doors Timber & timber with

glass panels

Windows Timber, painted Sashes 2:2 in 2 storey bays with hipped roofs

Porches/gates/path Brick moulded Doric piers

Any other Comments

Score Townscape 2 Positive Contribution or Group value

Score Architecture 2 Good example of period

Score History 2 1840-1914

Score Archaeology 0 No archaeological value

Score Community 0 No importance

Score Condition 2

Total Score 8 Minor alterations or extension that can be reversed without affecting the character of the

building

Description of Building St Mark's Terrace is divided into 3 blocks, separated by Cyprus & Harford Streets, with 2

blocks of 5 houses, (echoed in the smaller one of two) with a symmetrical grouping around the central entrance blocks. All are set back from the road with paths leading to the front

doors.





### Reservoir Building, City Road/Hall Road

Area of City: Lakenham Date of Survey: 12/05/2008 ID: 369

Type of Building: Public Service, Utility Approximate Date of Building: 19th Century

Feature Building materials Description

Walls Brick 2 cross gables with horizontal bands of blue engineering brick

Roof Slate Pitched & gabled Goo

Chimney/s

Doors Timber Arched heads in blue engineering brick, fanlight over Go

Windows Timber Small sashes Goo

Porches/gates/path Gabled porch Go

Any other Comments

Score Townscape 1 Minor Significance

Score Architecture 2 Good example of period

Score History 2 1840-1914

Score Archaeology 0 No archaeological value

Score Community 2 Importance to local community

Score Condition 3

Total Score 10 Original condition

Description of Building Plain well built pump house or treatment works in red brick & tile.





Condition

Good



### **Tudor House, corner Clarence Road/Lower Clarence Road**

Area of City: Thorpe Date of Survey: 07/04/2010 ID: 310

Type of Building: Housing Approximate Date of Building: 1890

Feature Building materials Description Condition

Brick Dark red brick. Flemish bond.Basket-weave patterned gables to dormers. Stone around windows painted cream

Roof Slate 2 dormer windows set into roof. Ornate cut wooden barge boards - original.

Roof not original

Chimney/s Red brick One stack with 4 high moulded brick chimneys- mock Tudor design. 2nd stack

with 2 high brick chimneys.

Doors

Walls

Windows UPVC All good replacements

Porches/gates/path Flint coated in pitch Walls surrounding property are a distinguishing feature of Thorpe Hamlet

boundaries.

Any other Comments Originally a single dwelling - now run as a B&B. Extension - brick/glass conservatory on back of

building. Formerly the Station Master's house. In the garden is an underground Ice House. Inside are lots of stained glass windows - John Gilpin riding to York. The original stained glass

windows of nursery rhymes which had been taken out are now in store.

Score Townscape 1 Minor Significance

Score Architecture 2 Good example of period

Score History 2 1840-1914

Score Archaeology 0 No archaeological value

Score Community 2 Importance to local community


Score Condition 2

Total Score 9 Minor alterations or extension that can be reversed without affecting the character of the

building

Description of Building





### 55-61 (odd) College Road

Area of City: Golden Triangle Date of Survey: 26/08/2009 ID: 174

Type of Building: Housing Approximate Date of Building: Late 1893-94

FeatureBuilding materialsDescriptionConditionWallsRed brickWhite painted window dressings & quoins. Brickwork Flemish bondVery Good

Roof Slate Hipped

Chimney/s Brick & stone with glazed Central stack has fine stonework and brickwork

pots

Doors Timber/glazed doors, Fine blocking around doors and fine swan neck pediments Very Good

stone/plaster(?) surrounds

Windows Timber, painted Sashes 2:1 - with curved heads, Stone dressings painted white.

Porches/gates/path

Any other Comments Designed by George Skipper. This fine terrace of four houses in excellent condition, stands out

from those around.

Score Townscape 2 Positive Contribution or Group value

Score Architecture 2 Good example of period

Score History 2 1840-1914

Score Archaeology 0 No archaeological value

Score Community 0 No importance

Score Condition 3

Total Score 9 Original condition

Description of Building This terrace is distinguished by its rusticated quoins and door surrounds.





Very Good

Good - some weathering to stone.

### 190-192 College Road

Area of City: Golden Triangle Date of Survey: 11/05/2009 ID: 144

Type of Building: Housing Approximate Date of Building: 1890

 Feature
 Building materials
 Description
 Condition

 Walls
 Red brick
 Stepped gables - triangular pediment above gable windows. String course below window on north wall.
 Good

Roof Pitched, red tiles Ball finials to gables Good

Chimney/s Red brick Tall, central with three pots per house Good

Doors Timber 192 - north side , round arched double side door with ogee surround with fleur- Good

de-lis above

Windows Timber sash 190 south side 2-bay windows on both floors Very good

192 bay window on east side.

Porches/gates/path

Any other Comments A pair of houses distinguished by a tall chimney & well detailed gable brickwork.

Score Townscape 1 Minor Significance

Score Architecture 2 Good example of period

Score History 2 1840-1914

Score Archaeology 0 No archaeological value

Score Community 0 No importance

Score Condition 3

Total Score 8 Original condition

Description of Building



Good



### 197, 199 College Road

Area of City: Golden Triangle Date of Survey: 05/07/2010 ID: 324

Type of Building: Housing Approximate Date of Building: 1890-1910

Feature	Building materials	Description	Condition
Walls	Red brick	Stepped gables above bay windows capped with tiles and ball finials. Moulded brick pediments over gable windows	Good
Roof	Red pin tiles	Sprocketted eaves to central section	Good
Chimney/s	Brick	1 set for each house, 6 pots each	Good
Doors	Timber with decorative glass	Brick arches above shallow porch with ogee drip mould and fleur-de-lys above.	Good
Windows	Painted timber, some UPVC	2 storey bay per house, 2 windows in roof, 1 above door,2 dormer lights. 197 has upvc replacements at 1st floor, all 2nd floor windows are upvc	Good



Any other Comments Semi-detached. Many decorative details identical to 190/192 opposite - clearly by same builder.

Score Townscape 2 Positive Contribution or Group value

Score Architecture 2 Good example of period

Score History 2 1840-1914

Score Archaeology 0 No archaeological value

Score Community 0 No importance

Score Condition 2

Total Score 8 Minor alterations or extension that can be reversed without affecting the character of the

ouilding

Description of Building A pair of 3 storey semi-detached houses with prominent gables & symmetrical bays, set apart

from the adjoining houses.





### 200/226 (even) College Road

Area of City: Golden Triangle Date of Survey: 11/05/2009 ID: 149

Type of Building: Housing Approximate Date of Building: 1900

Feature	Building materials	Description	Condition
Walls	Red brick	Cornice has bracketed brick dentil course. String course above GF bay windows	Good
Roof	Mainly slate,	212 has modern tiles, several have roof lights	Good
Chimney/s	Red brick	1 per house through roof ridge mainly with original square pots	Good
Doors	Timber with glazed panels	Set back within porches with stained glass to 2 upper panels and ornate knockers	Good
Windows	Timber, sash	All with single bay windows which alternate square/three-sided	Good
Porches/gates/path	Some original low brick walls with engineering brick hogs-back copings	Decorative porches set back with ornate mouldings- keystone at top and carved capital and decorative glazed tiles on sides. Many black & red quarry tiled paths	Good



#### Any other Comments

Score Townscape 2 Positive Contribution or Group value

Score Architecture 2 Good example of period

Score History 2 1840-1914

Score Archaeology 0 No archaeological value

Score Community 0 No importance

Score Condition 2

Total Score 8 Minor alterations or extension that can be reversed without affecting the character of the

building

Description of Building An attractive above average row of 14 terraced houses, many in original condition.



### Southways, 1A College Road

Area of City: Golden Triangle Date of Survey: 26/08/2009 ID: 175

Type of Building: Housing Approximate Date of Building: 1890's

Feature Building materials Description Condition

Walls Red brick Flemish bond with mock Tudor close studding & bracing on gables

Roof Slate & pantile Double pitched with gables, plain barge boards, lean-to at side - pantiled

Chimney/s Red brick - Tall plain stacks with unglazed clay pots

Doors Timber and glass Leaded lights

Windows Timber/stone Sash windows 1:1 - Fine stone dressing, especially Unthank Road side

Porches/gates/path Wood with slate roof Open timber porch has lean-to roof over adjoining side bay.

Any other Comments Brick garage on side with lean-to roof and interesting large diamond-shaped tiles.

Score Townscape 2 Positive Contribution or Group value

Score Architecture 2 Good example of period

Score History 2 1840-1914

Score Archaeology 0 No archaeological value

Score Community 0 No importance

Score Condition 2

Total Score 8 Minor alterations or extension that can be reversed without affecting the character of the

building

Description of Building A fine end of road house that stands out as the entrance to College Road from Unthank Road.





### Bunnett Square, 131 - 139 (odd) and 132 - 148 (even) Colman Road

Area of City: Golden Triangle Date of Survey: 24/02/2009 ID: 133

Shop, Office, Factory Approximate Date of Building: C1928 Type of Building:

**Feature Building materials** Description Condition Walls Red brick 3 roundels inset above brick, pilaster. Good Roof **Pantiles** Mansard with dormers inset Fair Brick Oversailing courses. Fair Chimney/s Doors Timber Style of doorcase to Romany Rye pub is Georgian Fair Windows Timber and upvc Different styles, some upvc replacement at northern end.

Porches/gates/path Paviors and tarmac Set back from the road to allow car parking

Any other Comments Double parade of shops either side of Colman Road. Each block is closed off to the south with

a wider building, that on the east side the former Romany Rye pub is being redeveloped. Shops are set between recessed entrances to the flats above. Each has its own fascia with brick piers topped by roundels aligned with the capitals. The façade above the shop fronts is articulated by the spacing of the windows & with 3 larger roundels under the deep cornice. Dormers are set

into the steeply pitched roof.

Score Townscape 3 Important e.g.focal point

Score Architecture Good example of period

Score History 1914-1945

Score Archaeology No archaeological value

Score Community Importance to local community

Score Condition

Minor alterations or extension that can be reversed without affecting the character of the **Total Score** 10

building

Description of Building A well designed piece of deliberate townscape in the same style as the Mile Cross/ Drayton

Road shops built in 1928.





Fair

### **Colman Infant School Colman Road**

Area of City: Golden triangle Date of Survey: 29/11/2011 ID: 370

Type of Building: School Approximate Date of Building: 1906

• • • • • • • • • • • • • • • • • • • •			
Feature	<b>Building materials</b>	Description	Condition
Walls	Red brick	White stone dressings. New extension in grey brick	Good
Roof	Slate	Steeply pitched with some dormers and three traditional ventilators	Good
Chimney/s		Two on gable ends of main hall with square pots	Good
Doors	Timber?	Modern replacements	Good
Windows	Timber	Double glazed to match originals on North, UPVC on South to old design.	Good
Porches/gates/path	Brick walls	to road, with iron railing by gate. Tarmac paths and car park	Good

Any other Comments Fine ornate Clock Tower with working clock and clock faces on four sides and classical arched Copyright - Th

top with copper covered cupola and fine weather vane.

Score Townscape 2 Positive Contribution or Group value

Score Architecture 2 Good example of period

Score History 2 1840-1914

Score Archaeology 0 No archaeological value

Score Community 2 Importance to local community

Score Condition 1

Total Score 9 Extensions are significant but principal part of building remains unaltered

Description of Building





# Earlham Library, Colman Road

Area of City: Golden Triangle Date of Survey: 24/02/2009 ID: 132

Type of Building: Public Service, Utility Approximate Date of Building: 1929

Type of Ballaling.		, ipp. s.iate Date of Danishing.	
Feature	<b>Building materials</b>	Description	Condition
Walls	Brick and render	1929 brick pilasters with pebble dash between. Pediment above door extends over side windows to give an impressive entrance Pedimented gable to east side	Good
Roof	Pantiles	Double pitch to gables	Good
Chimney/s	Small one to rear		Good
Doors	Timber & glass	2 pilasters on each side of entrance door which is in a single storey porch with broken pediment over	Good
Windows	Timber and upvc	Small window above main part has been replaced. Leaded windows to sides of entrance, semi-circular above door in semi-circular setting. Original windows on north side roundel In north and semi-circular to south which is now upvc	Good



#### Porches/gates/path

Any other Comments Good Art Deco lettering on the pediment

Score Townscape 3 Important e.g.focal point
Score Architecture 2 Good example of period

Score History 1 1914-1945

Score Archaeology 0 No archaeological value

Score Community 2 Importance to local community

Score Condition 3

Total Score 11 Original condition

Description of Building A much used community facility in original condition.



#### 80 and 80A Connaught Road

Area of City: Heigham Date of Survey: 30/11/2011 ID: 373

Type of Building: Corner Shop and worksho Approximate Date of Building: 1880-90

Feature	Building materials	Description	Condition
Walls	Buff brick	Projecting alternate header course at eaves and above shop front	Good
Roof	Concrete 'pantiles', grey	Hipped roof	Good
Chimney/s	Buff brick	Single square stack with oversailing courses and cogging below, single square pot and boiler flue	Good
Doors	Glazed timber and boarded	Multi-paned glazed door to shop, (10 lights) Boarded doors/shutters to Maud Street with glazed internal doors to workshop.	Good
Windows	Timber	Replacement top-hung casements, 'sash' appearance. Shop windows have 6 lights and two lights at sides of projecting bays with arched heads.	Good

Porches/gates/path Concrete Forecourt

Any other Comments Number 80A on Connaught Road has been incorporated into the shop at ground floor and there

is a flat over.A rare survivor on the street scene, retaining both its original form and its

community function, as a cycle shop.

Score Townscape 2 Positive Contribution or Group value

Score Architecture 1 Typical of period

Score History 2 1840-1914

Score Archaeology 0 No archaeological value

Score Community 2 Importance to local community

Score Condition 2

Total Score 9 Minor alterations or extension that can be reversed without affecting the character of the

building

Description of Building Formerly a grocer and provision merchant, which in 1911 was run by William Hazell. The

wide opening on Maud Street allowed for the sale of fodder which is symbolised by the bull's head on the keystone, together with Number 78 (a former bakery) opposite which has a wheatsheaf on its keystone. These two pieces of commercial decoration were inspired by that

at the Agricultural Hall(1882) on Prince of Wales Road.





#### Former Constitution Public House, 140 Constitution Hill

Area of City: Sewell Date of Survey: 27/11/2009 ID: 210

Type of Building: Public House, Brewery Approximate Date of Building: 1920s

Feature Building materials Description Condition

Walls Brick, timber and render, tilled on gable Main building red brick with recessed brick arches above flat doors. Timber framing and render on jettied side gable. Cruck frame to front gable. Tile hung

over dormers

Roof Red tile Plain pin tiles, with well-made conical roof above semi-circular bay. Separate Good

gable over jettied side wing. Moulded angle tiles

Chimney/s Brick One large shaped stack in front range. Two smaller chimneys on one-storey Good

back ranges.

Doors Timber and glass Nice, square panelled outer doors, coloured glazing on inner door panel Good

Windows Timber Striking double-height semi-circular bay with two 8-light windows in each, Very good

leaded panes. Large bay 8-light below jetty at side.

Porches/gates/path Recess between outer and inner front doors

Any other Comments

Score Townscape 3 Important e.g.focal point

Score Architecture 2 Good example of period

Score History 1 1914-1945

Score Archaeology 0 No archaeological value

Score Community 2 Importance to local community

Score Condition 3

Total Score 11 Original condition

Description of Building A delightful example of good Art Deco architecture, with interesting detail - a 'cruck' frame to

the front gable, a little pagoda roof over the semi-circular bay, and interesting use of timber

framing on jettied side of gable. Good brick arches over doorways





# **5 Constitution Opening**

Area of City: Sewell Date of Survey: 27/11/2009 ID: 211

Type of Building: Housing Approximate Date of Building: ?1800s

• •	_		
Feature	<b>Building materials</b>	Description	Condition
Walls	Painted render	Cream painted	Good
Roof	Pantiles	Black, glazed. Change in pitch suggests front extended outwards from original cottage.	Good
Chimney/s	2 brick stacks, one at either gable end, 2 pots each	2 brick stacks, one at either gable end, 2 pots each. Nicely shaped.	Good
Doors	Timber	Panelled	Good
Windows	UPVC replacements	Strawberry Hill Gothic style, 4 X mullioned windows, each 3X2 light with pointed arch in upper lights.	Good



Porches/gates/path Small tiled porch

Any other Comments This cottage is hidden behind Constitution Hill. It probably pre-dates most houses in the area.

Score Townscape 1 Minor Significance

Score Architecture 2 Good example of period

Score History 3 Pre1840

Score Archaeology 0 No archaeological value

Score Community 0 No importance

Score Condition 2

Total Score 8 Minor alterations or extension that can be reversed without affecting the character of the

building

Description of Building



#### 225 Dereham Road

Walls

Date of Survey: 04/05/2009 ID: 141 Area of City: Heigham

Type of Building: Housing Approximate Date of Building: c1870

**Feature Building materials** Description Condition Extension left of front door sympathetic

Roof Grey slate Shallow pitched, hipped Good

Chimney/s Buff brick Shallow stack of 4, & stack of 2 buff clay pots Fair

Doors Central, painted timber Recessed below arch & lintel on console brackets Good with glazed upper panel

**UPVC** Windows Casements in sash style Good

Porches/gates/path White painted doorcase Good

Any other Comments Built c 1870 as a rectory for St Martin at Oak and St Michael Coslany. & Rectors named in

Directories until in 1967 sold. Property now functions as a guest house.

Score Townscape 2 Positive Contribution or Group value

Costessey white brick

Score Architecture 2 Good example of period

Score History 2 1840-1914

Score Archaeology 0 No archaeological value

2 Score Community Importance to local community

Score Condition 2

Minor alterations or extension that can be reversed without affecting the character of the **Total Score** 10

building

Description of Building





Good

# 303-319 (odd) Dereham Road

arched porch above

Good example of period

No archaeological value

1840-1914

No importance

building

houses

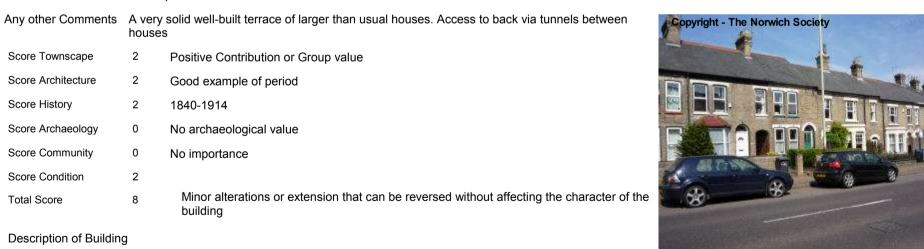
2

Area of City: Heigham Date of Survey: 26/04/2009 ID: 112

Type of Building: Housing Approximate Date of Building: 1890?

Type of building.	riousing	Approximate Date of Building. 1050:	
Feature	<b>Building materials</b>	Description	Condition
Walls	White brick	Long terrace of ten houses, 2 storey, stepped up slight slope of road. Larger frontages than usual	Good
Roof	Slate	With terracotta ridge tiles and dentil soffits	Good
Chimney/s	White brick	One corbelled stack/dwelling, each with 4-6 pots	Good
Doors	Wood	some original glazed panelled doors remain. Good decorated door surrounds and lintels.	Some good
Windows	Wood	Some original sash windows remain- especially good in bay windows, with 4 pane upper sash and single pane lower. Others UPVC replacements	Some good
Porches/gates/path	Some recessed front doors with	Some tiled paths and original (?) railings on low front walls	Some good





Description of Building

Score Townscape

Score Architecture

Score Archaeology

Score Community

Score Condition

**Total Score** 

Score History

# Notre Dame Preparatory School, 147 Dereham Road

Area of City: Heigham Date of Survey: 12/05/2009 ID: 115

Approximate Date of Building: 1956 (?) School Type of Building:

**Building materials** Feature **Description** 

Walls Red brick Bond not noted Good

Roof Red pantiles Lantern in centre

Chimney/s

Doors

Windows **UPVC** 4 rectangular with semi-circular top

Porches/gates/path Gateway 2 brick pillars

Any other Comments

Score Townscape 2 Positive Contribution or Group value

Score Architecture 2 Good example of period

Post 1945 Score History

Score Archaeology No archaeological value

Score Community 2 Importance to local community

Score Condition

Minor alterations or extension that can be reversed without affecting the character of the Total Score 8

Description of Building Unusual H-shaped with 2 chapel-like pavilions at either end N & S. Timber & lead


ventilator/lantern on roof of South pavilion.

Condition



Good

Good



#### Park Cottage, Dereham Road

Area of City: Heigham Date of Survey: 26/04/2009 ID: 110

Type of Building: Housing Approximate Date of Building: 1860's

**Feature Building materials** Condition Description Walls Rendered (brick?) Square white painted building, 2 storeys. Dentil decoration below eaves Excellent Red pantiles Excellent Roof Shallow pitched, pyramidal Chimney/s Brick Central stack with string course and dentil decoration. Three terracotta pots Excellent Doors Timber/ UPVC Rather a shame

Good UPVC replacements Vertical 'mullions' in 3 divisions, 2 small windows on first floor, 2 larger on either Good

side of front door on ground floor.

Porches/gates/path All three Porch- little tiled pitched roof on wooden frame; gates/railings - cast iron with

good gate posts; path - paving stones laid in shingle.

Any other Comments A recently renovated cottage: originally connected with Woodlands Park opposite. Name

plaque above porch.

Score Townscape 2 Positive Contribution or Group value

Score Architecture 2 Good example of period

replacement

Score History 2 1840-1914

Score Archaeology 0 No archaeological value

Score Community 0 No importance

Score Condition 2

Windows

Total Score 8 Minor alterations or extension that can be reversed without affecting the character of the

building

Description of Building



Excellent



#### Potters House Church, Dereham Road

Area of City: Heigham Date of Survey: 31/05/2009 ID: 140

Type of Building: Church, Chapel Approximate Date of Building: 1904 (Foundation stone)

FeatureBuilding materialsDescriptionConditionWallsRed brickGoodRoofTilesGood

Chimney/s

Doors Timber Good

Windows Stone Gothic arch with trefoils. Good

Porches/gates/path Stone Double arch Corinthian column Good

Any other Comments 1901 A F Scott. Listed in Pevsner quote "Hectic Gothic front of brick and stone" Was Baptist

church. Foundation stone 1904 George White. Originally had a spire on top of the tower see

Picture on 'Picture Norfolk' (Library)

Score Townscape 3 Important e.g.focal point

Score Architecture 3 Association with well known local architect or unusual design

Score History 2 1840-1914

Score Archaeology 0 No archaeological value

Score Community 2 Importance to local community

Score Condition 2

Total Score Minor alterations or extension that can be reversed without affecting the character of the

building

Description of Building This former Baptist Church's visual prominence on Dereham Road, its role within the

community & its architectural merit make it an important local building



Copyright - The Norwich Society

#### Former Queen Charlotte Public House, 286 Dereham Road

Area of City: Heigham Date of Survey: 26/04/2009 ID: 111

Type of Building: Public House, Brewery Approximate Date of Building: 1900-1910

Feature	<b>Building materials</b>	Description	Condition
Walls	White painted brick	Handsome 2 storey building with Dutch (2) gables and mock timber-framed corner extension.	Fair
Roof	Red tiles	Double-pitched to gable ends and hipped cross bay to back of building. Terracotta finial and finish to dutch gables.	Good
Chimney/s	Brick	Three tall stacks on slopes of roof, each with three round pots.	Good
Doors	Wood	Outer porch doors visible - one a modern replacement, others paired glazed good quality.	Fair
Windows	Wood	Arched paired sashes to ground and first floor. One bricked up, glazing in arch;	Good

Porches/gates/path 2 porches Later porches

Any other Comments This PH needs intervention before similar fate to Earl of Leicester just down the road.

Score Townscape 2 Positive Contribution or Group value

Score Architecture 2 Good example of period

Score History 2 1840-1914

Score Archaeology 0 No archaeological value

Score Community 2 Importance to local community

Score Condition 2

Total Score 10 Minor alterations or extension that can be reversed without affecting the character of the

building

Description of Building One of the large pubs built to fuel the expanding Heigham area at the turn of the century with

interesting Arts and Crafts detailing.





#### 5-7 Dereham Road (former Regal Cinema)

Area of City: Heigham Date of Survey: 31/05/2009 ID: 139

Type of Building: Public Service, Utility Approximate Date of Building: 1938

Feature Building materials Description Condition

Walls Brick, rendered below

Roof

Chimney/s

Doors Steel/Glass

Windows Concrete mullions, steel

frames

Porches/gates/path Timber Canopy

Any other Comments Former Regal Cinema. Built by Thomas Gill and Son of Norwich. Architects V E Harrison and J

Owen Bond. Now a public house.

Score Townscape 3 Important e.g.focal point

Score Architecture 1 Typical of period

Score History 1 1914-1945

Score Archaeology 0 No archaeological value

Score Community 2 Importance to local community

Score Condition 2

Total Score 9 Minor alterations or extension that can be reversed without affecting the character of the

building

Description of Building A prominent local landmark in typical 1930's cinema style.





#### The Willows Lodge, Dereham Road

Area of City: Heigham Date of Survey: 26/04/2009 ID: 109

Type of Building: Housing Approximate Date of Building: 1900

**Feature Building materials** Description Condition Walls Red brick Single storey double range at back Very good Roof Slate & tile With horizontal bands of red tiles. Decorative bargeboards Good Brick Good Chimney/s One single stack, one with diamond set chimneys Doors Timberboarded Good

Windows Replacement upvc

Porches/gates/path Porch Gabled roof over, Arts and Crafts carving on wooden lintel. More decorative Needs attention

bargeboarding

Any other Comments An Arts and Crafts cottage which served as the Lodge to the Willows Children's Home, now

defunct.

Score Townscape 2 Positive Contribution or Group value

Score Architecture 2 Good example of period

Score History 2 1840-1914

Score Archaeology 0 No archaeological value

Score Community 0 No importance

Score Condition 2

Total Score 8 Minor alterations or extension that can be reversed without affecting the character of the

building

Description of Building





#### 1 Dereham Road (former Barn Tavern)

Area of City: Heigham Date of Survey: 02/06/2009 ID: 129

Type of Building: Public House, Brewery Approximate Date of Building: 1956

**Feature Building materials** Condition Description Walls Brick Buff brick, now discoloured, curved with gables at each end Good Roof Pin tiles Swept roof between gables Good Brick Good Chimney/s Two, tall square stacks. Original, hardwood with stained glass panels in fanlight/casement. Good Doors Timber Timber Casements, 8 lights with 6 or 4 to 1st floor windows. Good Windows

Porches/gates/path Good

Former Barn Tavern PH, now a cane furniture shop. Anchor symbols on base of both gables (Bullard's Anchor Brewery.) This building was bombed in 1942 & rebuilt in 1956, it turns the

corner of Dereham Road & Barn Road very nicely.

Score Townscape 3 Important e.g.focal point
Score Architecture 2 Good example of period

Score History 0 Post 1945

Score Archaeology 0 No archaeological value

Score Community 0 No importance

Score Condition 3

Any other Comments

Total Score 8 Original condition

Description of Building



Copyright - The Norwich Society



### Florida Shoe Group/Van Dal Factory, Dibden Road

Area of City: Sewell Date of Survey: 27/11/2010 ID: 239

Type of Building: Shop, Office, Factory Approximate Date of Building: 1911/12

Feature	<b>Building materials</b>	Description	Condition
Walls	Red brick	W alls original red brick. Decorative red/grey rubbed brick around some front windows/doors. Decorative bottom portion of front wall in brown glazed brick.	Average - good
Roof	Grey slate	Six joined gable end buildings, grey slate, some later concrete replacements, half of each roof is skylight.	Fair
Chimney/s	Steel cladding	One tall industrial chimney, clad in steel.	Fair
Doors	Timber/steel	Several replacements.	Good
Windows	Timber/steel/UPVC	Large multi paned windows at front of building. Many upvc replacements.	Fair



Porches/gates/path

Any other Comments Factory retains its large original core structure. Many extensions/replacements over years. Built

by Chittocks around 1911, as Eagle Shoe Works. Taken over by Florida Shoe Group in 1960s.

Van Dal still operating there. Much of factory let out to other companies.

Score Townscape 2 Positive Contribution or Group value

Score Architecture 1 Typical of period

Score History 2 1840-1914

Score Archaeology 0 No archaeological value

Score Community 2 Importance to local community

Score Condition 1

Total Score 8 Extensions are significant but principal part of building remains unaltered

Description of Building This shoe factory is a dominant feature in the local townscape as well as a part of the

industrial history of Norwich.



### **Drinking Fountain, Earlham Cemetery**

Area of City: Heigham Date of Survey: 15/05/2009 ID: 122

Type of Building: Public Service, Utility Approximate Date of Building: 1892

Feature Building materials Description Condition

Walls stone & marble 4 sided with 2 small drinking bowls to North & South sides & inscriptions to East Fair

& West

Roof stone domed, with ball finial & arched pediments Good

Chimney/s

Doors

Windows

Porches/gates/path

Any other Comments Initials AW carved into pediments on all sides. Inscription: 'Presented by the chairman of the

Burial Board Committee Alderman Ambrose Winter - dated 16th August 1892' Fountain is non-

operational but has a functioning tap set in to the West side.

Score Townscape 2 Positive Contribution or Group value

Score Architecture 2 Good example of period

Score History 2 1840-1914

Score Archaeology 0 No archaeological value

Score Community 0 No importance

Score Condition 2


Total Score 8 Minor alterations or extension that can be reversed without affecting the character of the

building

Description of Building A distinctive feature to the south of the former chapel, it is beside the main drive to the

Crematorium.





## Former Roman Catholic Chapel, Earlham Cemetery

Area of City: Heigham Date of Survey: 15/05/2009 ID: 124

Type of Building: Church, Chapel Approximate Date of Building: 1875

Condition **Feature Building materials Description** Walls Flint Some knapped flint stones, with stone dressings Good. Roof Slate Alternating grey slates, some shaped with rounded ends. 5 rows cut straight Good edges then 2 rows rounded. Finials are stone crosses at each end

Chimney/s N/a

Porches/gates/path

Doors Timber Double entrance doors- oak . Ornate iron handle and key hole Good.

Windows Stone and glass, some 2 pairs of gothic stone tracery lights, plain glass with small upper leaded lights Fair leaded lights over. Rose window at West gable.

Stone and flint

Projecting pointed porch has pairs of stone columns beneath carved capitals.

Iron boot scrapers either side of porch.

Any other Comments This former chapel is now used to store building materials.

Score Townscape 3 Important e.g.focal point Score Architecture 2 Good example of period

Score History 1840-1914

Score Archaeology 0 No archaeological value

Score Community No importance

Score Condition 3

Original condition **Total Score** 10

Description of Building A 2 bay burial chapel in Gothic style: its hexagonal stone tower has an upper open arcade to

the south west corner. A prominent landmark within the Earlham Cemetery.



Good

# **Jewish Chapel, Earlham Cemetery**

Area of City: Heigham Date of Survey: 15/05/2009 ID: 121

Type of Building: Church, Chapel Approximate Date of Building: 1856

Feature	Building materials	Description	Condition
Walls	Brick and stone	Red brick and stone	Good
Roof	Slate	Grey slates	Good
Chimney/s	-		
Doors	Wood	Plain wooden painted black - original iron door furniture - ring handle and keyhole	Good
Windows	Metal and glass	5 glass windows:- metal frames - stone gothic shaped surrounds. Plain glass probably not original- at rear of building. Small window over front door	Good

Porches/gates/path Stone Cut shaped stone Bit worn

#### Any other Comments

Score Townscape 3 Important e.g.focal point
Score Architecture 2 Good example of period

Score History 2 1840-1914

Score Archaeology 0 No archaeological value

Score Community 2 Importance to local community

Score Condition 1

Total Score 10 Extensions are significant but principal part of building remains unaltered

Description of Building Small, functional plain Jewish chapel - of interest historically, which is still in use & so

important for the local community.



## North Lodge, Earlham Cemetery

Area of City: Heigham Date of Survey: 15/05/2009 ID: 123

Type of Building: Public Service, Utility Approximate Date of Building: 1856

**Building materials** Condition Feature Description Walls Brick Polychromatic brickwork Good Roof Slate Grey slates . Leading good. Good Chimney/s Brick 1 stack - 2 red and white. King pots new. Good Original - ironwork facsimile copies as originals smashed. Owner says door Doors Wood Good arches are Caen stone. Windows Glass leaded Glass leading not original - owner says. Good Porches/gates/path Brick All original Good



Any other Comments Cemetery keepers house.

Score Townscape 2 Positive Contribution or Group value

Score Architecture 2 Good example of period

Score History 2 1840-1914

Score Archaeology 0 No archaeological value


Score Community 0 No importance

Score Condition 2

Total Score 8 Minor alterations or extension that can be reversed without affecting the character of the

building

Description of Building One of 2 lodges in Gothic style, which mark the Cemetery entrances.



# South Lodge, Earlham Cemetery

Area of City: Heigham Date of Survey: 15/05/2009 ID: 125

Type of Building: Housing Approximate Date of Building: Built1856 altered 1895

FeatureBuilding materialsDescriptionConditionWallsBrickPolychromeGood

Roof Slate Grey slate - pitched & gabled with gabled bays Good condition, but a bit neglected? Lead

work good.

Chimney/s Brick High ornate red and white brick chimneys - 8 sided stacks in groups of 2 and 4. Good

Doors Timber - iron Timber door - blacksmith-made iron hinges.

Windows Glass and stone Tall ornate trefoil stone work Good

Porches/gates/path Brick and stone Brick porch - stone arch - only half visible. Good

Any other Comments Owned by Norwich City Council

Score Townscape 2 Positive Contribution or Group value

Score Architecture 2 Good example of period

Score History 2 1840-1914

Score Archaeology 0 No archaeological value


Score Community 0 No importance

Score Condition 2

Total Score 8 Minor alterations or extension that can be reversed without affecting the character of the

building

Description of Building One of 2 lodges in the Gothic style built for cemetery staff which mark the cemetery entrances.



# 150-168 (even) Earlham Road

Area of City: Golden Triangle Date of Survey: 11/05/2009 ID: 146

Type of Building: Housing Approximate Date of Building: late 19th Century

Feature	Building materials	Description	Condition
Walls	Buff brick (Costessey whites)	Grey coloured brickwork with semi-circular arches over doors and moulded brick cornice & string course.	Good
Roof	Slate	Grey slate to main roof and on triangular gables over windows	Good
Chimney/s	Brick, 1 - 4 flues per house	Ornate brickwork with many original pots	Good
Doors	Timber and glass	All original, timber panels with stained glass lights.	Good
Windows	Timber sash 1:1	Original timber sash windows with decorative lintels and plain sills and decorative brickwork beneath	Good

All have recessed porches with keystones over with steps up to the front doors

Any other Comments Terrace of 10 substantial houses between College & Recreation Roads. Two-storey, and all in

fairly original condition and looking excellent as a group.

Score Townscape 1 Minor Significance

Score Architecture 2 Good example of period

Score History 2 1840-1914

Score Archaeology 0 No archaeological value

Score Community 0 No importance

Score Condition 3

Porches/gates/path

Total Score 8 Original condition

Description of Building This fine terrace is similar in style to many in College Road, but is an unusually late example

of buff brick





Good

## 205-221 (odd) Earlham Road

Area of City: Heigham Date of Survey: 15/05/2009 ID: 120

Type of Building: Housing Approximate Date of Building: 1907 (date stone)

* *			
Feature	<b>Building materials</b>	Description	Condition
Walls	Brick, red	Flemish bond, moulded brick cornice & string course.	Good
Roof	Slate	All original slate except for 3 houses with concrete tiles. All apex tiles in place - ornamental	Good
Chimney/s	Brick, red	Square with 4 pots, stacks have brick cogging & oversailing courses	Good
Doors	Timber panels, half stained glass	Original stained glass windows except for two houses	Good
Windows	Timber sashes, painted	Original sash windows - except for two houses with upvc windows. 2 storey bays, canted for 205 - 209 & square for remainder.	Good
Porches/gates/path	Brick porch	Red brick porch - ornamental cement arches painted white. Recessed front doors.	Good



Any other Comments 205 - 209 are part of the longer & slightly earlier terrace which ran from the cemetery gates, only 195 remains with 197-203 bomb damaged infill.

Score Townscape 2 Positive Contribution or Group value

Score Architecture 1 Typical of period

Score History 2 1840-1914

Score Archaeology 0 No archaeological value

Score Community 0 No importance

Score Condition 3

Total Score 8 Original condition

Description of Building Most of this terrace of large early Edwardian houses are in good original condition. The dutch

gables to numbers 211 & 213 are distinguishing features.



## St Thomas Parish Rooms, Earlham Road

Area of City: Golden Triangle Date of Survey: 05/07/2010 ID: 325

Type of Building: Church, Chapel Approximate Date of Building: Late C19th

Feature Building materials Description Condition

Walls Red brick 7 buttresses each side with red caps

Roof Pantile Roof vents

Chimney/s

Doors Timber with glass above Triple brick arch with stone drip mould under shallow stone capped gable. Side

door under pointed brick arch

Windows Glass and brick Rectangular with moulded brick mullions and transoms and brick drip mould

Porches/gates/path

Any other Comments The interior was destroyed by fire in 2007 and the interior has since been refitted. It was also

damaged during WWII

Score Townscape 2 Positive Contribution or Group value

Score Architecture 2 Good example of period

Score History 2 1840-1914

Score Archaeology 0 No archaeological value

Score Community 2 Importance to local community

Score Condition 2

Total Score 10 Minor alterations or extension that can be reversed without affecting the character of the

building

Description of Building An important local community building, as well as a local landmark.



#### St Thomas's Church, Earlham Road

Area of City: Golden Triangle Date of Survey: 05/07/2010 ID: 326

hinges.

Church, Chapel Approximate Date of Building: 28 Oct 1886 Type of Building:

Feature	Building materials	Description	Condition
Walls	Red brick with stone dressings	3 buttresses with stone caps. Black engineering bricks cap plinth. Stone string course and drip moulds. Dentil course under eaves.	Good
Roof	Red pin tiles	Cast iron gutters and down pipes with 1887 on hoppers.	Good
Chimney/s	Brick	1 over NW aisle	Good
Doors	2 Timber and glass	Double doors, stone arch with drip mould.	Good
Windows	7 lancet type	Gothic style, pointed arch with coloured glass, E end - triple pointed arch with coloured glass. Aisle - decorated style window	Good
Porches/gates/path		2 main on s side at chancel end, 2 in lean-to at west, timber door with iron	



Any other Comments

Badly bombed in WWII in June 1942- the roof destroyed but restored. The original architect was Ewan Christian and the restoration by A J Chaplin. The church re-opened in 1954.

Score Townscape 3 Important e.g.focal point

Typical of period Score Architecture

Score History 2 1840-1914

Score Archaeology No archaeological value 0

2 Score Community Importance to local community

Score Condition 3

Original condition 11 **Total Score** 

Description of Building This church is a local landmark, as well as a valuable community resource.

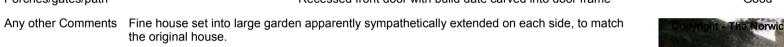


# **St Albans Vicarage Eleanor Road**

Area of City: Lakenham Date of Survey: 29/11/2011 ID: 372

Vicarage Approximate Date of Building: 1924 Type of Building:

• • • • • • • • • • • • • • • • • • • •			
Feature	<b>Building materials</b>	Description	Condition
Walls	Red Brick	Tile-hung bay, string course between ground and first floor	Good
Roof	Pantiles	2 half height gabled windows, flat roof over bay window	Good
Chimney/s	Brick	one three pots, one with single pot	Good
Doors	Timber	Front door is original with ornate eclesiastical knocker. Patio door is UPVC	Good
Windows	UPVC	Replacement windows, double glazed	Good
Porches/gates/path		Recessed front door with build date carved into door frame	Good





Score Townscape

Positive Contribution or Group value

Score Architecture Good example of period

Score History 1914-1945

No archaeological value Score Archaeology

Importance to local community Score Community 2

the original house.

Score Condition 2

Minor alterations or extension that can be reversed without affecting the character of the **Total Score** building

Description of Building



#### Gas holder Gas Hill

Area of City: Thorpe Date of Survey: 21/12/2011 ID: 377

Type of Building: Gas holder Approximate Date of Building: Late 19th Century?

Feature Building materials Description Condition

Walls Painted steel Open circular steel framework, 16 sided with central and upper lattice bands with tension rods across each bay. Each vertical frame is buttressed by a

tapering steel framed support to its full height

Roof

Chimney/s

Doors

Windows

Porches/gates/path

Any other Comments This former gas holder and frame is a fine example of its kind and a well known local landmark.

Score Townscape 3 Important e.g.focal point

Score Architecture 1 Typical of period

Score History 2 1840-1914

Score Archaeology 0 No archaeological value

Score Community 0 No importance

Score Condition 3

Total Score 9 Original condition

Description of Building



Good



#### Heath House Public House, 99 Gertrude Road

Area of City: Sewell Date of Survey: 29/11/2009 ID: 227

Type of Building: Public House, Brewery Approximate Date of Building: 1936 (carved on front)

Feature Building materials Description Condition

Walls Plastered and red brick Good

Roof Tiles Good

Chimney/s Brick Good

Doors Timber Good

Windows Timber Original Good

Porches/gates/path

Any other Comments Belonged to Steward and Patteson brewery (S and P are carved into the timber on the other

façade of the building), it is in a prominent position on Gertrude Road. There is a large lawn

behind the pub, accessed via steps, which is set out as a bowling green.

Score Townscape 2 Positive Contribution or Group value

Score Architecture 2 Good example of period

Score History 1 1914-1945

Score Archaeology 0 No archaeological value


Score Community 2 Importance to local community

Score Condition 1

Total Score 8 Extensions are significant but principal part of building remains unaltered

Description of Building One of Norwich's Road House Public House's, dating from the inter-war expansion of the City.





#### Alexandra Tavern, Gladstone Street/Stafford Street

Area of City: Heigham Date of Survey: 24/05/2009 ID: 119

Type of Building: Public House, Brewery Approximate Date of Building: 1860s?

Feature Building materials Description

Walls Buff brick

Roof Grey slate Pitched, hipped

Chimney/s Buff brick 2 large stacks

Doors Timber & glass Central on corner

Windows Timber, painted 1st floor sashed, ground floor, display.

Porches/gates/path

Any other Comments This is a smaller public house than the Belle Vue (ID 117)

Score Townscape 2 Positive Contribution or Group value

Score Architecture 1 Typical of period

Score History 2 1840-1914

Score Archaeology 0 No archaeological value

Score Community 2 Importance to local community

Score Condition 1

Total Score 8 Extensions are significant but principal part of building remains unaltered

Description of Building A smaller terraced street corner PH

#### Condition





## **Trafford Arms Public House, 61 Grove Road**

Area of City: Lakenham Date of Survey: 20/06/2008 ID: 11

Type of Building: Public House, Brewery Approximate Date of Building: rebuilt 1953

Feature Building materials Description

Walls Buff brick

Roof Plain tiles Swept roof

Chimney/s Brick tall stack, setback from main roof

Doors Timber & glass

Windows Steel frames Crittall windows

Porches/gates/path

Any other Comments Public House - early post WWII, rebuilt after destruction by enemy action in 1942. Pleasant

curved front, carefully designed to 'fit in' locality.

Score Townscape 3 Important e.g.focal point

Score Architecture 1 Typical of period

Score History 0 Post 1945

Score Archaeology 0 No archaeological value

Score Community 2 Importance to local community

Score Condition 3

Total Score 9 Original condition

**Description of Building** 



Good

Good

Good

Good

Good





## St Alban's Church, Grove Walk

Area of City: Lakenham Date of Survey: 14/09/2008 ID: 37

Type of Building: Church, Chapel Approximate Date of Building: 1932 -38

Feature Building materials Description Condition

Walls Flint & brick Flint walls with brick dressings, tower in 2stages with brick stepped string below Good

the first stage

Roof not visible

Chimney/s N/a

Doors

Windows Leaded Round headed lancets to the aisles, doubled in the clerestory

Porches/gates/path

Any other Comments Dominant position on corner of Grove Walk and Eleanor Road. There is a statue of St Alban on

the East end.

Frieze behind the altar is by John Piper.

Score Townscape 3 Important e.g.focal point

Score Architecture 3 Association with well known local architect or unusual design

Score History 1 1914-1945

Score Archaeology 0 No archaeological value

Score Community 4 Significant event or use

Score Condition 3


Total Score 14 Original condition

Description of Building 1932-8 by Cecil Upcher (Pevsner) square tower, 3 porches, two fronting Grove Walk, one

fronting Eleanor Road. Brick and round flint. The church is both a local landmark & an

important community facility.





# Mousehold Pavilion (Zaks Restaurant), Gurney Road

Area of City: Sewell Date of Survey: 15/05/2009 ID: 142

Public Service, Utility Approximate Date of Building: 1901 Type of Building:

Description Condition Feature **Building materials** 

Walls Timber farmed & boarded, 3 bays with balcony Fair

Red plain tiles Leaded glass square lantern atop pitched hipped roof Fair Roof

Doors Timber entrance door Some doors fold back in warm weather Fair

Timber with multiple panes

Any other Comments Boulton and Paul manufacturers, Norwich on plaque outside. Japanese-style former sports

> pavilion on Mousehold Heath. Now a restaurant called Zaks. Built 1901, plaque names J J Dawson Paul Esq Mayor, Sir Charles Gilman Chairman of Conservators. During WW1 the 17th

and 21st Lancers used the building as their Officers Club.

Score Townscape 3 Important e.g.focal point

some red brick

Score Architecture Good example of period

Score History 2 1840-1914

Score Archaeology No archaeological value

Score Community 2 Importance to local community

Score Condition 2

Chimney/s

Windows

Porches/gates/path

Minor alterations or extension that can be reversed without affecting the character of the **Total Score** 11

building

Description of Building A Landmark building on Mousehold Heath.



## Hewett School, Hall Road/Cecil Road

Area of City: Lakenham Date of Survey: 31/08/2008 ID: 63

Type of Building: School Approximate Date of Building: 1956-8

Feature Building materials Description Condition

Walls Steel, buff brick Steel frame, brick clad Fair

Roof Felt? Flat Fair

Chimney/s

Doors Steel, glass Fair

Windows Steel framed Horizontal pattern, Crittall type, though some replacements Fair

Porches/gates/path Very large green playing field area along Lakenham Road fence boundary Good

Any other Comments 
Intact large open quads of 2 storey classrooms & a central hall/theatre with blank walls relieved

by occasional jutting brick pattern. Designed by David Percival, City Architect.

Score Townscape 3 Important e.g.focal point

Score Architecture 3 Association with well known local architect or unusual design

Score History 0 Post 1945

Score Archaeology 0 No archaeological value

Score Community 2 Importance to local community

Score Condition 3

Total Score 11 Original condition

Description of Building 
'Impressive loose group, one-storeyed along road but with 2-storey pavilions at one end and

a 4-storey slab of classrooms at right angles' (Pevsner)







#### 85a, 87-89 Hall Road

Area of City: Lakenham Date of Survey: 21/07/2008 ID: 33

Type of Building: Housing Approximate Date of Building: 1886

Feature Building materials Description

Walls Buff brick

Roof Slate

Chimney/s Buff brick On ridge with panels 7 oversailing courses, multiple buff pots

Doors Timber Arched heads

Windows Timber 4:4 sashes

Porches/gates/path

Any other Comments

Score Townscape 2 Positive Contribution or Group value

Score Architecture 1 Typical of period

Score History 2 1840-1914

Score Archaeology 0 No archaeological value

Score Community 0 No importance

Score Condition 3


Total Score 8 Original condition

Description of Building A mid- nineteenth century terrace of three houses, in buff brick including the end gables.

85a was built for the housekeeper of No. 87.

Condition





#### Hall Road Business Park, Hall Road

Area of City: Lakenham Date of Survey: 26/02/2011 ID: 363

Type of Building: Civil Defence Control Cent Approximate Date of Building: 1943

Feature	<b>Building materials</b>	Description	Condition
Walls	Brick	Standard house bricks of the period. (Fletttons)some have been painted.	Good
Roof	Concrete	Flat roofs	Fair
Chimney/s	Brick Tower	The former Boiler house, to the South of the site, tower had a siren on top in 1979	Fair
Doors	Steel, timber	Some original heavy steel doors remain.	Fair
Windows	Steel framed	Some original Crittall windows	Fair



Porches/gates/path

Any other Comments Formerly known as Hewetts Yard, built as the Civil Defence HQ for Norwich towards the end of

WW2.(Buildings are seen on aerial photographs taken in 1943, but not on those taken in 1942.) This complex was purpose built to replace the Centre which was originally housed below the War Memorial at City Hall; then in a building in Heigham Grove.

Score Townscape 0 Neutral

Score Architecture 3 Association with well known local architect or unusual design

Score History 1 1914-1945

Score Archaeology 0 No archaeological value Score Community 4 Significant event or use

Score Condition 1

Total Score 9 Extensions are significant but principal part of building remains unaltered

Description of Building

Now a small industrial estate with many occupants, the original buildings consist of: a central range of brick buildings, constructed around a courtyard. Originally consisting of (possible) sleeping and cooking quarters, as well as a decontamination building, the boiler house and stores. Two ranges of long single storey open fronted buildings to its North (Ambulance garages with 4 longer units at the West end to accommodate Green Goddesses) and to the West (garages and a Pumping Station.) This complex of buildings' historic use during WW2 and unusual construction make it of considerable significance to the City's history.

Copyright - The Norwich Society



# Railway Bridge, Hall Road

Area of City: Lakenham Date of Survey: ID: 52

Type of Building: Bridge Approximate Date of Building: 1849

Feature Building materials Description

Walls Red brick Brick cogging to arches, cross banded.

Roof

Chimney/s

Doors

Windows

Porches/gates/path

Any other Comments

Score Townscape 2 Positive Contribution or Group value

Score Architecture 1 Typical of period

Score History 2 1840-1914

Score Archaeology 0 No archaeological value

Score Community 2 Importance to local community

Score Condition 3

Total Score 10 Original condition

Description of Building Brick constructed railway Bridge carrying Hall Road at an angle over course of old railway

line. Now a cycle path. A local landmark with community value.

Condition

Poor



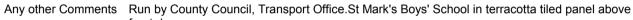


# St Mark's Boys' School, Hall Road

Area of City: Lakenham Date of Survey: 21/07/2008 ID: 34

Approximate Date of Building: 1867 Type of Building: School

Feature	<b>Building materials</b>	Description	Condition
Walls	Brick	Red brick with darker brick patterning on gables	Good
Roof	Slate	Grey slate with terracotta ridge tiles	Good
Chimney/s	Brick, clay pots	Single stack with 4 pots	Good
Doors	Timber	Panelled double doors at front	Good
Windows	Timber	Large multi-paned windows in groups of 3 on gable walls	Good
Porches/gates/path	Brick, Wrought iron	Original gate & posts, high brick boundary walls with darker brick patterning	Good



front door.

Score Townscape 3 Important e.g.focal point Score Architecture Good example of period

Score History 1840-1914

Score Archaeology No archaeological value

Score Community No importance

Score Condition

3 Original condition **Total Score** 10

Description of Building 1897. Survives virtually intact - A prominent local landmark.





#### Hanover Road - West Side

Area of City: Golden Triangle Date of Survey: 11/01/2009 ID: 81

Type of Building: Housing Approximate Date of Building: Early C20th

Feature Building materials Description Condition

Walls Costessey White bricks Short similar terraced houses although some bricks painted white

Roof Grey pantiles

Chimney/s On ridge All uniform stacks good

Doors

Windows Bay All uniform Some replacement windows

Porches/gates/path small walls

Any other Comments

Score Townscape 2 Positive Contribution or Group value

Score Architecture 1 Typical of period

Score History 2 1840-1914

Score Archaeology 0 No archaeological value

Score Community 0 No importance

Score Condition 3

Total Score 8 Original condition

Description of Building





# Laurence Scott 'Gothic Works', Hardy Road

Area of City: Thorpe Date of Survey: 07/04/2010 ID: 308

Type of Building: Shop, Office, Factory Approximate Date of Building: 1898

Feature Building materials Description Condition

Walls Brick Red, Flemish bond - Words 'Gothic Works' made in brick - high on gable. Stone

dressing

Roof Tiled

Chimney/s

Windows

Doors

to later ranges

Stone mullioned & Crittall

Original stone mullioned with leaded panes. Some open - others are small paned leaded windows set in stone surrounds. On the side of the building -

arched shape windows

Porches/gates/path Stone Stone entrance porch - arched with stone roses

Any other Comments The original range of 1898 was extended by 1 bay, then by a further 6 bays before 2 further

ranges were built at right-angles in 1907 & 1920. Bronze plaque to William H Scott 1862 - 1838 - Founder of these works 1883 Clock and bronze plaque to those workmen who died in

the 1914 - 1919 Great War - L & S & Co.

Score Townscape 3 Important e.g.focal point

Score Architecture 2 Good example of period

Score History 2 1840-1914

Score Archaeology 0 No archaeological value

Score Community 2 Importance to local community

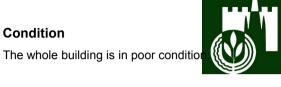
Score Condition 1


Total Score 10 Extensions are significant but principal part of building remains unaltered

Description of Building A building which is important to the industrial history of the City with a fine commemorative

clock. It is a large factory building in various phases (probably 5) between 1898 & 1920 for

Lawrence Scott & Electromotors.





# 1 Henley Road

Area of City: Golden Triangle Date of Survey: 16/02/2009 ID: 96

Type of Building: Housing Approximate Date of Building: 1906-07

Feature Building materials Description Condition

Walls Red brick white render Red tile hanging on bays of one block Fair

Roof Plain tiles, red

Chimney/s Red brick Three on ridge, one on roof

Doors Timber with small inset

glass

Windows Timber frames Casement windows, in groups of four, some replacements, some leaded

Porches/gates/path Brick porch, red Recessed porches, 'keyhole' design

Any other Comments 6 Terraced Houses. Architects: Postle and Webster, Redwell Street.

Score Townscape 2 Positive Contribution or Group value

Score Architecture 2 Good example of period

Score History 2 1840-1914

Score Archaeology 0 No archaeological value

Score Community 0 No importance

Score Condition 2

Total Score 8 Minor alterations or extension that can be reversed without affecting the character of the

building

Description of Building The deliberate asymmetry of this group of 6 houses must have been designed to contrast

with the symmetry of the Victorian terrace (Nos.51-59) opposite. No. 60 turns the corner to Henley Road & its two large gables were picked up in the grouping of the smaller gables above the bays in the two central blocks, where one pair has contrasting red tile hanging & decoration between floors. Finally the imposing design of No. 60 was echoed on a reduced

scale at No.68 at the other end of the block.





# Laurence Scott Factory, Kerrison Road

Area of City: Thorpe Date of Survey: 16/03/2011 ID: 366

Type of Building: Shop, Office, Factory Approximate Date of Building: 1930

FeatureBuilding materialsDescriptionConditionWallsRed/Brown brickSymmetrical Flemish bond in 7 baysExcellent

Roof Curvilinear Roof in 7 waves over 7 bays, glazed gable skylights across each bay Excellent

Chimney/s n/a

Doors Timber Central panelled double doors with etched glass fanlight & moulded stone Excellent

rectangular surround.

Windows Powdered aluminium Replacements for original Crittall, same style. 2nd floor windows 1 bay wide, Excellent

framed ground & 1st floor 3 windows/bay

Porches/gates/path Stone steps Original flight of 5 steps, 2 pairs of brick piers with stone ball caps either side. Good

Any other Comments 
Circular stone plaque above door with LSE in Deco lettering.

Score Townscape 2 Positive Contribution or Group value

Score Architecture 2 Good example of period

Score History 1 1914-1945

Score Archaeology 0 No archaeological value

Score Community 4 Significant event or use

Score Condition 2

Total Score 11 Minor alterations or extension that can be reversed without affecting the character of the

building

Description of Building Once Lawrence & Scott Electronics drawing offices, this is a significant building for the

industrial history of Norwich, now sympathetically converted to housing.





# Ketts Hill Bakery and Ketts Tavern, 25-27 Ketts Hill

Area of City: Thorpe Date of Survey: 17/01/2010 ID: 279

Type of Building: Shop, Office, Factory Approximate Date of Building: Early 19th century

**Building materials** Description Walls Painted brick Well kept Good

Roof Red pantiles Pitched Good

Chimney/s Brick, clay pots Central stack four pots, end gable two pots

Timber & glass 3 varied Doors

Windows Timber, painted Sash first floor, ground floor very varied

Porches/gates/path

**Feature** 

Two attached buildings but varied uses of them reflects the appearance of each one. In addition Any other Comments

to the bakery and the tavern there is also a hairdressers.

Positive Contribution or Group value Score Townscape 2

Score Architecture Typical of period

Score History 2 1840-1914

Score Archaeology 0 No archaeological value

Score Community 2 Importance to local community

Score Condition

Minor alterations or extension that can be reversed without affecting the character of the Total Score

building

Description of Building A well known building at the bottom of Ketts Hill.





Condition

## Norwich Prison, Knox Road

Area of City: Thorpe Date of Survey: 06/03/2010 ID: 343

Type of Building: Public Service, Utility Approximate Date of Building: 1887

FeatureBuilding materialsDescriptionConditionWallsRed brickmassive outer walls and gatehouse of prison. Originally barracks. Pilasters andWell-maintained

shallow arches in brickwork of gatehouse

Roof Lead Lead at front of gatehouse. Barbed wire at top of walls. Good

Chimney/s

Doors Double doors, metal Massive metal double doors with wicket (smaller door) for pedestrians Good

Windows

Porches/gates/path Tarmac road Hedges either side give some greenery

approach

Any other Comments Reminiscent of fortified Renaissance gateways, with massive Doric piers & pediment marking

the curved entrance, suggesting the regiment's strength.

Score Townscape 3 Important e.g.focal point

Score Architecture 2 Good example of period

Score History 2 1840-1914

Score Archaeology 0 No archaeological value

Score Community 2 Importance to local community

Score Condition 1

Total Score 10 Extensions are significant but principal part of building remains unaltered

Description of Building The Former entrance to the Britannia Barracks, converted for prison use in 1971.





# **Estate, Lavengro Road**

Area of City: Thorpe Date of Survey: 10/10/2010 ID: 337

Type of Building: Housing Approximate Date of Building: 1920-30s

. , p = 0. = aag.	3	, , , , , , , , , , , , , , , , , , ,	
Feature	<b>Building materials</b>	Description	Condition
Walls	Brick	Brown/red brick walls with red brick lintels. Mainly terraced housing	Good
Roof	Tiles	Dark (?) concrete pan tiles	Good
Chimney/s	Tall brick stacks	One large stack with four pots/two houses	Good
Doors	Timber and glass	Some original doors with glass panels windows on either side remain.	Good
Windows	Timber and glass	Many original timber sashes remain. Some replacements.	Good
Porches/gates/path	Pretty canopy	Above front doors with curved brackets supporting.	Good

Any other Comments This estate is beautifully laid out in an enviable position looking towards the City from the

heights of Mousehold Heath. Self-contained community in tree-lined street.

Scored as a group

Score Townscape 2 Positive Contribution or Group value

Score Architecture 2 Good example of period

Score History 1 1914-1945

Score Archaeology 0 No archaeological value

Score Community 2 Importance to local community

Score Condition 2

Total Score 9 Minor alterations or extension that can be reversed without affecting the character of the

building

Description of Building





# **York Tavern, 1 Leicester Street**

Area of City: Golden Triangle Date of Survey: 18/01/2009 ID: 84

Type of Building: Public House, Brewery Approximate Date of Building: 1860 - 80

Feature Building materials Description Condition

Walls Costessey white bricks Good

Roof Black pantile Good

Chimney/s Buff Brick 2 stacks, side and ridge

Doors Timber & glass Splayed entrance door Fair

Windows Timber, painted Entrance area large oval topped windows (4), remainder sash. Good

Porches/gates/path

Any other Comments

Score Townscape 2 Positive Contribution or Group value

Score Architecture 2 Good example of period

Score History 2 1840-1914

Score Archaeology 0 No archaeological value

Score Community 2 Importance to local community

Score Condition 2

Total Score 10 Minor alterations or extension that can be reversed without affecting the character of the

building

Description of Building A prominent corner pub.





# **67 Lindley Street**

Area of City: Lakenham Date of Survey: 27/08/2008 ID: 10

Type of Building: Public House, Brewery Approximate Date of Building: Late 19th Century

FeatureBuilding materialsDescriptionConditionWallsBrick, paintedProjecting band of brickwork at 1st floor with recessed panels below 1st floorGood

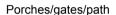
windows

Roof Slate Hipped Good

Chimney/s Buff brick Large stack with 4 buff clay pots Good

Doors Timber, painted Splayed corner entrance door with narrow side panels, glazed Good

Windows Timber 7 Painted timber sashes, 1:1 Good



Any other Comments

Score Townscape 3 Important e.g.focal point

Score Architecture 1 Typical of period

Score History 2 1840-1914

Score Archaeology 0 No archaeological value

Score Community 2 Importance to local community

Score Condition 2

Total Score 10 Minor alterations or extension that can be reversed without affecting the character of the

building

Description of Building Large corner building, fronting Lindley St/City Road. Built 1887 as Public House, 'Cricketers

Arms' - Steward ^ Patteson. Closed as a PH 1996. Now a funeral parlour.





# 106 and 108 Magdalen Road

Area of City: Sewell Date of Survey: 14/12/2009 ID: 231

Type of Building: Housing Approximate Date of Building: 1840-50s

Feature	<b>Building materials</b>	Description	Condition
Walls	Buff brick		Good
Roof	Glazed pantiles		Good
Chimney/s	Buff brick	Chimneys either end of roof	Good
Doors	Timber& glazed upper panels	Fan light over. 106 original leaded windows in panelled door	Good
Windows	Timber sash	Original sash windows throughout both houses - 6:6. Buff brick rubbed brick arches over windows	Good
Porches/gates/path	Brick	106 original wrought iron gate. Arched brick work over doorway.	Good



Any other Comments Both detached and identical. Both houses on 1861 census. 108 originally owned by family firm of watchmakers on Magdalen Street. Double fronted - good examples of early Victorian houses.

Score Townscape 2 Positive Contribution or Group value

Score Architecture 2 Good example of period

Score History 2 1840-1914

Score Archaeology 0 No archaeological value

Score Community 0 No importance

Score Condition 3

Total Score 9 Original condition

Description of Building Pair of early terraced houses.



# St Paul's Community Hall, Magdalen Road

Area of City: Sewell Date of Survey: 14/12/2009 ID: 229

Type of Building: Public Service, Utility Approximate Date of Building: 1950's

Feature Building materials Description Condition

Walls Red brick Interesting tower to right of building- function unknown -decorative? Bell tower? Good

Roof Pan tiles Good

Chimney/s

Doors Timber - oak? Modern Romanesque arch over double doors Good

Windows Plain glass Tall small windows - brick arch over

Porches/gates/path

Any other Comments The Parish of St Paul's had been united with St Saviour's in 1920. Following the destruction of

the church of St Paul on Barrack Street by a bomb in 1942 the congregation used St Saviour's, retaining a wooden mission hall on Magdalen Road, built in 1892. During the early 1950's this was found to be unsafe. J P Chaplin designed this Mission Hall. There is no record of the sculptor of the rugged hermit saint, in the spirit of Epstein, over the entrance. The Golden Legend states that this was the first hermit saint, whose daily bread was brought him by a crow.

who perceptively doubled the ration when St Anthony visited.

Score Townscape 2 Positive Contribution or Group value

Score Architecture 1 Typical of period

Score History 0 Post 1945

Score Archaeology 0 No archaeological value

Score Community 2 Importance to local community

Score Condition 3

Total Score 8 Original condition

Description of Building This former Church Hall is now a Montessori School. The octagonal tower is a local landmark.





# The Artichoke, 1 Magdalen Road

Area of City: Sewell Date of Survey: 14/12/2009 ID: 228

Approximate Date of Building: 1932 Type of Building: Public House, Brewery

Feature	Building materials	Description	Condition
Walls	Knapped flint and red brick	Random flint with brick cills & dressings, 2 corner towers with rectangular range to North with covered veranda	Good
Roof	Plain tiles, red	2 corners have conical roofs with lead cappings & distinctive curly iron brackets supporting the gutters.	Good
Chimney/s	Red brick and Engineering brick	Tall stack in angle between curved ranges with leaded lights beside the flues.2 smaller red brick ordinary chimneys	Good
Doors	Oak, boarded	Wide oak boards and "antique" ironmongery with unusual tiled surrounds.	Good
Windows	Leaded lights	Leaded and metal framed. Tiled lintels mullions & transoms & brick reveals.	Good

The back range has an attractive covered verandah with timber framed soffit.



Porches/gates/path

Any other Comments Reputed to have been a C15th leper house, then almshouse later workhouse. Present building

rebuilt 1932, still displays some Youngs, Crawshay and Youngs windows. First licence 1867

(Norwich Pubs A-Z website).

Score Townscape 3 Important e.g.focal point Score Architecture 2 Good example of period

Plain tiles, brick

piers

Score History 1914-1945

Score Archaeology No archaeological value

Score Community Importance to local community

Score Condition

Minor alterations or extension that can be reversed without affecting the character of the **Total Score** 10

building

Description of Building A most unusual Landmark public house on a main route into the City.



Good

# The Dyers Arms Freehouse, 145 Magdalen Road

Area of City: Sewell Date of Survey: 14/12/2009 ID: 233

Type of Building: Public House, Brewery Approximate Date of Building: 1863

Feature Building materials Description Condition

Walls Red brick Brick wall,- Flemish bond Good

Roof Glazed pantiles Good

Chimney/s Red brick Red pots, two stacks

Doors Timber & glazed Front door not original but style in keeping with age of pub. Side door, arched

lintel

Windows Painted timber 6:6 sash to 1st floor- original. Red brick lintels over. Large later 28 pane

windows on either side of front door

#### Porches/gates/path

Any other Comments Corner public house. On end of Elm Terrace. name painted on wall over front door in 1930's

lettering.

Score Townscape 2 Positive Contribution or Group value

Score Architecture 1 Typical of period

Score History 2 1840-1914

Score Archaeology 0 No archaeological value

Score Community 2 Importance to local community

Score Condition 2


Total Score 9 Minor alterations or extension that can be reversed without affecting the character of the

building

Description of Building Also known as address 2-4 Lawson Street, St Clements Without. First licensee was Sarah

Briggs, beer shop keeper (William H Briggs - Dyer) in 1861. Granted a full licence 20/4/1954

on removal from the CELLAR HOUSE, King Street



Fair



# The White House, Marionville Road

Area of City: Sewell Date of Survey: 06/10/2009 ID: 189

Type of Building: Housing Approximate Date of Building: 1850

Condition Feature **Building materials Description** Walls Rendered Brick Rendered quoins at corners, Dentilled brick course below eaves, Tie bars Good Roof Black glazed pantiles Pitched tiled roof Good Chimney/s Costessey white bricks Two pot with oversailing brick course at top and string course below. Good Doors Timber Good Windows Timber Sash windows with four panes - 3 on front and 2 on south. **Original Good** 

Porches/gates/path Iron Upcurving sweeping roof with decorative ironwork along crest and pinnacle. Iron Good

trellis up sides

#### Any other Comments

Score Townscape 2 Positive Contribution or Group value

Score Architecture 2 Good example of period

Score History 2 1840-1914

Score Archaeology 0 No archaeological value

Score Community 0 No importance

Score Condition 2

Total Score 8 Minor alterations or extension that can be reversed without affecting the character of the

building

Description of Building Good example of early Victorian family home adjacent to St Clement's Park being the sole

survivor in an area of new modern housing.





# **County Hall and County Record Office, Martineau Lane**

Area of City: Lakenham Date of Survey: 15/07/2008 ID: 14

Type of Building: Shop, Office, Factory Approximate Date of Building: 1968 & 2004

Feature Building materials Description

Walls steel framed, concrete &

brick cladding

Roof

Chimney/s

Doors Windows

Porches/gates/path

Any other Comments County Hall Archt. Reginald H Uren. Opened by HM The Queen on 24th May 1968. Record

Office opened by HM The Queen on 5th February 2004.

Score Townscape 3 Important e.g.focal point

Score Architecture 3 Association with well known local architect or unusual design

Score History 0 Post 1945

Score Archaeology 0 No archaeological value

Score Community 4 Significant event or use

Score Condition 3

Total Score 13 Original condition

Description of Building As Norfolk County Council's Head Office linked to the County Record Offices & Archive

Centre, this building has significance for the city & the county as a whole.







# Avenue Road School, Milford Road/Caernarvon Road

Area of City: Golden Triangle Date of Survey: 05/07/2010 ID: 323

School Approximate Date of Building: 1893 Type of Building:

• • • • • • • • • • • • • • • • • • • •			
Feature	<b>Building materials</b>	Description	Condition
Walls	Red brick	Stone dressings. Terracotta tile "Girls", "Boys", "Infants" Board School.	Good
Roof	Slate	Stone ball finials on gables	Good
Chimney/s	Various		Good
Doors	Mainly modern timber and glass		Good
Windows	Glass and timber	Triple windows in gable end of main range. Sash. 3 large arched windows to hall.	Good
Porches/gates/path	2 porches:	"Girls" on Milford Road. "Boys" on Caernarvon Road, Infants on Milford Road	Good



Score Townscape 3 Important e.g.focal point Score Architecture 2 Good example of period

Score History 1840-1914

Score Archaeology No archaeological value

Score Community Importance to local community

2 Score Condition

Minor alterations or extension that can be reversed without affecting the character of the **Total Score** 11

building

Description of Building This is a good example of a Victorian city Board School built to accommodate large numbers. It is an extensive group of buildings, mostly original with some modern extensions but it is still possible to see the original lay-out with a large central hall and a range of gable-ended class rooms. A separate infants school to the west.





# Bridge over old railway line, Mill Close

Area of City: Lakenham Date of Survey: ID: 53

Type of Building: Bridge Approximate Date of Building: 1849

Feature Building materials Description

Walls Brick Polychrome, with 3 arches

Roof

Chimney/s

Doors

Windows

Porches/gates/path

Any other Comments The tall retaining wall which supports the old embankment behind, has 6 flat buttresses. This

wall combined with the bridge help to define the character of this area.

Score Townscape 2 Positive Contribution or Group value

Score Architecture 1 Typical of period

Score History 2 1840-1914

Score Archaeology 0 No archaeological value

Score Community 2 Importance to local community

Score Condition 3

Total Score 10 Original condition


Description of Building A brick constructed railway bridge carrying Mill Close over a cycle path (formerly a railway

line) A dominant feature in this area.

Condition

Poor





# Silver Road Baptist Church, Mousehold Avenue

Area of City: Thorpe Date of Survey: 10/10/2010 ID: 336

Type of Building: Church, Chapel Approximate Date of Building: early C20th

Feature	<b>Building materials</b>	Description	Condition
Walls	red brick	Plain with brick lintels above windows. Some windows bricked up in side of gable extension.	Good
Roof	Pin tiles	Steep pitch on main roof	Good
Chimney/s	2 stacks	Brick with two pots apiece	Fair
Doors	2 timber	Plain doors one with glass panels to side, one with fanlight over.	Good
Windows	17 various	4 pairs casement window in projecting gable wall with semi-circular window above. Main range with two casements at ground floor. Three 'Venetian' at first floor, 3 dormer above.	Good



Porches/gates/path

Path and grass surrounds

Any other Comments This former school is now the Church. Is the original lantern above the T-junction of the roof

with the pagoda roof and glazed side panels. This building adjoins the main church in Silver

Road (see ID 364)

Score Townscape 3 Important e.g.focal point

Score Architecture 2 Good example of period

Score History 1 1914-1945

Score Archaeology 0 No archaeological value

Score Community 2 Importance to local community

Score Condition 2

Total Score 10 Minor alterations or extension that can be reversed without affecting the character of the

building

Description of Building A dominant feature on the corner of Mousehold Avenue & Silver Road.



# Robin Hood Public House, 84 Mousehold Street, St James

Area of City: Thorpe Date of Survey: 10/10/2010 ID: 334

Type of Building: Public House, Brewery Approximate Date of Building: 1890

Feature	<b>Building materials</b>	Description	Condition
Walls	Red brick	Black painted plinth at base	Fair
Roof	Pantiles	Roof hipped over diagonal corner entry. Tiled hip capping.	Good
Chimney/s		3 stacks, brick with moulded oversailing courses. Square buff pots, 3 & 2	Fair
Doors	Timber, glass panels	Main door (replacement) in diagonal corner position slim glass windows either side. Straight onto street. Side door onto Mousehold Street.	Fair
Windows	UPVC	Eleven main 'sash' windows visible, replacement upvc, flap opening.	Fair



Porches/gates/path

Any other Comments A 'proper' local, remaining in a modern council estate. Nice 'Gothic' lettering on sign boards.

Small outbuildings/outside wc's behind in yard.

Score Townscape 3 Important e.g.focal point

Score Architecture 1 Typical of period

Score History 2 1840-1914

Score Archaeology 0 No archaeological value

Score Community 2 Importance to local community

Score Condition 2

Total Score 10 Minor alterations or extension that can be reversed without affecting the character of the

building

Description of Building



## **Coronation House, 11 Nelson Street**

Area of City: Heigham Date of Survey: 24/05/2009 ID: 181

Type of Building: Housing Approximate Date of Building: 1902

Feature	Building materials	Description	Condition
Walls	Red brick	Decorative square brick inserts (flowers etc) under windows etc on front of	Good
Roof	Grey tile		Good
Chimney/s	Buff brick	Decorative brickwork on stack	Good
Doors	Timber	Central door, recessed in porch. Original stained glass panel	Good

Windows Orig sash timber frame Now replacements, but in keeping

Porches/gates/path Porch enclosed in bay. Encaustic floor tiles in small porch area.

(yellow/red/black) 2 small stained glass windows (art nouveau) in porch either

side of door.

Any other Comments Substantial double-storey/double fronted house. Extended ground floor bay across width of

house including four sash windows and front door. Round arch with elaborate/decorative brickwork over recessed door. House originally owned by Blyth Builders, Yard at back entered via large brick archway, this now incorporated into separate new extension 1992 for Norwich

Housing Authority.

Score Townscape 2 Positive Contribution or Group value

Score Architecture Good example of period

Score History 1840-1914

Score Archaeology No archaeological value

Score Community 0 No importance

Score Condition

Minor alterations or extension that can be reversed without affecting the character of the 8 **Total Score** 

building

Description of Building A larger double fronted house with an unusual arched pediment in a street of predominately smaller plainer terraces.





# The Unthank Arms, 149 Newmarket Street

Area of City: Golden Triangle Date of Survey: 28/12/2008 ID: 70

Type of Building: Public House, Brewery Approximate Date of Building: 1880?

Feature Building materials Description

Walls Buff brick Tudor rose frieze pattern (bricks) below 1st floor window

Roof Slate Hipped with splayed corner, lead hips.

Chimney/s Brick, clay pots 2 stacks, each three pots

Doors Green painted timber

Windows Sash with dormers in roof

Porches/gates/path

Any other Comments

Score Townscape 2 Positive Contribution or Group value

Score Architecture 2 Good example of period

Score History 2 1840-1914

Score Archaeology 0 No archaeological value

Score Community 2 Importance to local community

Score Condition 3

Total Score 11 Original condition

Description of Building A prominent corner public house.

Condition

Good condition.

Good condition

Good condition





## Garden House Public House, 1 Pembroke Road

Area of City: Golden Triangle Date of Survey: 05/07/2010 ID: 328

Type of Building: Public House, Brewery Approximate Date of Building: 1893 (owner's evidence) 187

FeatureBuilding materialsDescriptionConditionWallsGrey brick at front, redRubbed brick above windows and arches above side doors. Decorative corniceGood

brick at rear above eaves

Roof Slate Good

Chimney/s Brick 1 at front with four square pots. Decorative overhanging brick courses. 2 stacks

at back, two square pots on each

Doors Timber and glass Traditional corner pub frontage. Timber with decorative panels between

windows with roundels attached

Windows Timber 2 large

Porches/gates/path

Any other Comments The licence of the WHITE HORSE, Coslany Street was removed to these premises 05.08.1879

and the sign changed to the GARDEN HOUSE TAVERN. Located on the corner of Pembroke Road and Denbigh Road. (Pembroke Road was Garden Road to 1893). Major renovations in March 1984 involved combining the Snug, Lounge Bar and Bar into one and renaming the

house FRIDAYS. Back to the GARDEN HOUSE 1987.

Score Townscape 2 Positive Contribution or Group value

Score Architecture 2 Good example of period

Score History 2 1840-1914

Score Archaeology 0 No archaeological value

Score Community 2 Importance to local community

Score Condition 2

Total Score 10 Minor alterations or extension that can be reversed without affecting the character of the

building

Description of Building This prominent corner Public House has a large garden at the side, once a bowling green.





### **Plumstead Estate**

Area of City: Thorpe Date of Survey: 12/04/2010 ID: 332

Type of Building: Housing Approximate Date of Building:

Feature Building materials Description Condition

dition



Roof

Chimney/s

Doors

Walls

Windows

Porches/gates/path

Any other Comments Didn't score highly enough individually to warrant inclusion, but nice area as a whole.[Record to

contain photographs. Scored for Group Value (JEN 30/10/2010)].

Also known as Pilling Park Estate.

Score Townscape 2 Positive Contribution or Group value

Score Architecture 2 Good example of period

Score History 2 1840-1914

Score Archaeology 0 No archaeological value

Score Community 0 No importance

Score Condition 2

Total Score 8 Minor alterations or extension that can be reversed without affecting the character of the

building

Description of Building



# 26-38 (even) Plumstead Road

Area of City: Thorpe Date of Survey: 06/03/2010 ID: 345

Type of Building: Housing Approximate Date of Building: 1904

**Building materials** Condition **Feature** Description

Walls Red brick with darker Plainly built but with good double brick arches above windows and doors. brick string courses Moulded brick dentil course below eaves, string course at first floor level.

Roof Tile Dark pantiles with pierced ridge tiles, end terraces have hipped roofs.

Chimney/s Brick Large apex stack between alternate houses.4 pots per stack, 2 pots per house.

Doors Timber/glass Very distinctive original doors, 3 panelled base, large shaped art nouveau

etched glass panel above

Windows Timber/glass Most houses have original timber two-light sashes.

Porch recessed Porches/gates/path Recessed porch with brick semi-circular arch over

brick

Any other Comments Date stone (1904) on No 32

Score Townscape 2 Positive Contribution or Group value

Score Architecture 2 Good example of period

Score History 1840-1914

Score Archaeology 0 No archaeological value

Score Community No importance

Score Condition

Minor alterations or extension that can be reversed without affecting the character of the **Total Score** 

building

Description of Building A well built early 20th century terrace of 7 houses with most features intact.





## Library, Plumstead Road

Area of City: Thorpe Date of Survey: 06/03/2010 ID: 342

Approximate Date of Building: 1938 Type of Building: Public Service, Utility

**Building materials** Condition Feature Description

Classic Art Deco style: stepped angle façade with parapet wall. 'String' courses Walls Red brick

of brick 'on end'. Mainly single storey

Roof Flat roof

Chimney/s

Central double doors Doors Glazed doors set back beneath integral canopy - original good

Symmetrically placed Windows Crittall windows

Porches/gates/path Path slopes down Gate posts either side

to main entrance

Any other Comments 
Cast iron rain water goods and Roman numerals on datestone over door.

Score Townscape Important e.g.focal point

Score Architecture Typical of period

Score History 1914-1945

Score Archaeology No archaeological value

Score Community Importance to local community

Score Condition 3

Original condition **Total Score** 10

Description of Building A much used local facility in its original condition.



Good



# 61-67 (odd) Recreation Road

Area of City: Golden Triangle Date of Survey: 11/05/2009 ID: 145

Approximate Date of Building: 1907 -1920 Type of Building: Housing

Feature	<b>Building materials</b>	Description	Condition
Walls	Red brick	61&63 pebble-dashed first floor and tile hangings over windows. 65 & 67 Similar with red brick columns by windows	Good
Roof	Red clay pantiles	No 67 has Velux windows in roof	Good
Chimney/s	Pebble-dashed brick, one per property	Dentilled red brick cornice, 4 round pots on each stack	Good
Doors	Wood and plastic	Not original	Good
Windows	sash, wood and plastic	61 & 63 some replacement upvc. 65 & 67 original timber sashes, 6:2 & 4:2 65 &67 original wood sash	Good



Porches/gates/path

Any other Comments 4 terraced villas. Two storey projecting bay windows with barge boards and connecting timber balconies. 61 & 63 the earlier pair with mock timber framing & 65 & 67 of 1920 with wider bays

Paths red and yellow tiles.

& brick below

Score Townscape Positive Contribution or Group value

Score Architecture Good example of period

Score History 1840-1914

Score Archaeology No archaeological value


Score Community No importance

Score Condition 2

Minor alterations or extension that can be reversed without affecting the character of the **Total Score** 

building

Description of Building A well preserved & distinctive terrace of early 20th Century houses.



Good

# Methodist Church, Rosebery Road

Area of City: Sewell Date of Survey: 15/11/2009 ID: 201

Type of Building: Church, Chapel Approximate Date of Building: 1908

Feature **Building materials** Description

Two small gothic towers at front on either side of doors Walls Red brick

Roof **Grey Slate** Very steeply pitched roof

Chimney/s N/A

Doors Timber Gothic stone arch over door

Gothic Windows Buttresses between windows, protected by wire netting

Porches/gates/path

Any other Comments A very large impressive church.

Score Townscape 3 Important e.g.focal point Score Architecture 2 Good example of period

Score History 2 1840-1914

Score Archaeology No archaeological value

Score Community 2 Importance to local community

Score Condition

Extensions are significant but principal part of building remains unaltered **Total Score** 10

Description of Building This church's grand scale makes it an important local landmark as well as a community

resource.

Condition

Fair

Fair

Fair

Fair





# The Lord Rosebery Public House, 94 Rosebery Road

Area of City: Sewell Date of Survey: 15/11/2009 ID: 200

Type of Building: Public House, Brewery Approximate Date of Building: 1880s

Condition **Feature Building materials** Description

Walls Red brick with buff brick Front has area which looks as if there was once a painting or advert

> portico Grey slate

Separate very tall stack projecting from side wall Chimney/s Brick stack Good

Doors Timber Could be original. Door on corner. Medium

Windows Timber sash Could be original. Rubbed brick arches and keystone Fair

Porches/gates/path Buff brick Fine classically inspired portico entrance framed by pilasters Why grey and not red brick?

Unusual gabled pediments over 1st floor windows

Any other Comments Very large Victorian Public House, re-opened.

Score Townscape 3 Important e.g.focal point

Score Architecture Typical of period

Score History 2 1840-1914

Score Archaeology 0 No archaeological value

Score Community 2 Importance to local community

Score Condition

Roof

Minor alterations or extension that can be reversed without affecting the character of the **Total Score** 10

building

Description of Building A prominent well detailed corner building.





# 9-19 (odd) Rowington Road

Area of City: Lakenham Date of Survey: 21/07/2008 ID: 32

Approximate Date of Building: Type of Building: Housing

**Building materials** Condition **Feature** Description

Walls Red brick Moulded dentils & cills Roof One has later roof light Pantiles

Chimney/s Brick On ridge

2 original with stained glass panels Doors Timber

Windows Painted timber Sash 1:1 in bays under close studded gables

Doors in recessed porches under curved arches with keystones Porches/gates/path

Any other Comments

Score Townscape 2 Positive Contribution or Group value

Good example of period Score Architecture 2

Score History 1840-1914

Score Archaeology 0 No archaeological value

Score Community No importance

Score Condition

Minor alterations or extension that can be reversed without affecting the character of the **Total Score** 

building

Description of Building A colourful Victorian terrace with dramatic Tudor style gables, which are jettied over the bays.







# St Barnabas Church, Russell Street

Area of City: Heigham Date of Survey: 16/06/2009 ID: 154

Church, Chapel Type of Building: Approximate Date of Building: 1903-06

Feature	Building materials	Description	Condition
Walls	Flint, stone and brick	Flint walls with stone dressings, Buttresses, stone with knapped flint insets	Good
Roof	Plain tiles, slates	Plain tiles on nave and chancel. Slates on aisles.	Good
Chimney/s	Flint and stone	Small chimney at junction of nave and chancel	Good
Doors	Timber	2 main doors at west end, tongued and grooved with iron hinges. Small vestry door.	Good
Windows	Stone	Main windows- pointed arch, gothic with stone mullions, leaded panes, some coloured glass. Clerestory windows rectangular window arches alternating brick and flint	Good
	Flint, stone and knapped flint	3-bay narthex at w end with two doors and window between. Buttresses and decorative pinnacles above. Large West window above.	Good
Any other Comments	A mainly Gothic style Anglican	church. Foundation stone June 11th 1903. Small bellcote on w	ne Norwich Soci



gable with single bell. Still in use as a church with additional community buildings on same site.

Architect A J Lacey (Pevsner)

Important e.g.focal point Score Townscape Score Architecture Good example of period

Score History 2 1840-1914

Score Archaeology 0 No archaeological value


Score Community Importance to local community

Score Condition

Minor alterations or extension that can be reversed without affecting the character of the **Total Score** 11 building

Description of Building A large early 20th Century church in the Gothic style which is a prominent feature in Russell

Street as well as a valuable community resource.



### 168 & 168A Silver Road

Area of City: Sewell Date of Survey: 15/04/2010 ID: 291

Type of Building: Shop, Office, Factory Approximate Date of Building: 1910

 Feature
 Building materials
 Description
 Condition

 Walls
 Red brick
 Adjoining shops of 4 bays with two central bays distinguished by the prominent
 Good

1st floor windows and gable over.

Roof Slate grey Grey slate roof with slate hips Good

Chimney/s

Doors Glazed and panelled 4 panelled, 2 upper panels glazed, 2 lower painted timber. Good

Windows Painted timber Former shop front windows and prominent central sash with an arched fanlight Good

over beneath a decorative stucco gable.

Porches/gates/path Brick steps and The railings and walls are modern and poor quality. Good

retaining walls and

railings

Any other Comments Formerly Norwich Co-operative Society shops with original name plaque and good quality

fascia signs which have been retained. The shops have been converted for residential use.

Score Townscape 2 Positive Contribution or Group value

Score Architecture 2 Good example of period

Score History 2 1840-1914

Score Archaeology 0 No archaeological value

Score Community 0 No importance

Score Condition 3

Total Score 9 Original condition

Description of Building





# **Baptist Church, 61 Silver Road**

Area of City: Sewell Date of Survey: 17/04/2010 ID: 364

Type of Building: Church, Chapel Approximate Date of Building: 1910

FeatureBuilding materialsDescriptionConditionWallsRed brick, stone capitals, tiled detailsCorner buttresses & string courses above & below clerestory on west front. Windows have canted or rounded & twisted brick columns between with fineGood

carved stone capitals depicting animals & foliage.

Roof Red plain tiles Steep pitched with gables with tumbling in & brick on edge copings. North slope Good

has 3 eyebrow dormers. Roof continuous over former schoolhouse, now church

behind.

Chimney/s

Doors Stained timber with Replacement double doors in 4 order brick arch to west front. Good

glazed panels

Windows Leaded lights & glass windows to nave & aisles have tall arched heads with brick voussioirs recessed Good

bricks to west round below deep tiled lintels

window

Porches/gates/path Concrete, brick, Unsympathetic ramp & railings to West entrance

steel

Any other Comments This church is now redundant.

Score Townscape 3 Important e.g.focal point

Score Architecture 3 Association with well known local architect or unusual design

Score History 2 1840-1914

Score Archaeology 0 No archaeological value

Score Community 0 No importance

Score Condition 2

Total Score 10 Minor alterations or extension that can be reversed without affecting the character of the

building

Description of Building This building is a dominant feature in the townscape with high quality window, brick &

stonework detailing.





### 85 Silver Road

Area of City: Sewell Date of Survey: 16/04/2010 ID: 288

Type of Building: Public Service, Utility Approximate Date of Building: 1890/1910

Feature Building materials Description Condition

Walls Red brick and pebble Red brick with rendered upper storey. Brickwork has string courses and banding. Good

dashed

Roof Plain tiles, red Gabled and hipped, sprocketed eaves, brick copings to gable. Good

Chimney/s Ornate brick, red 3no. With moulded brick plinths and cappings. 2 have multiple spiral stacks (4) Excellent

1 has 4 round brick stacks. Pots missing

Doors Timber Boarded Fair

Windows Mullion type and leaded Brick dressings and mullions and leaded lights, some plain glass replacements, Fair

lights Crittall type.

Porches/gates/path Brick with parapet Prominent double storey brick porch with asymmetric window and brick

pediment over and parapet

Any other Comments Good example of its type and only spoilt by the modern single storey lodge in front.

Score Townscape 2 Positive Contribution or Group value

Score Architecture 2 Good example of period

Score History 2 1840-1914

Score Archaeology 0 No archaeological value


Score Community 2 Importance to local community

Score Condition 1

Total Score 9 Extensions are significant but principal part of building remains unaltered

Description of Building The Arts & Crafts style tall 'medieval' chimneys & leaded windows distinguish this former

rectory.



Good



# Silver Rooms, Silver Road

Area of City: Sewell Date of Survey: 17/04/2010 ID: 289

Type of Building: Former Meeting Rooms Approximate Date of Building: Mid 19th Century

Condition **Feature Building materials Description** Walls Brick, red. Plain with stone kneelers to main gable & 2 side entrance gables with stone Fair copings Roof Slate Finial at apex of main gable, side aisles have hipped roofs at lower levels Fair Chimney/s Red brick Single rear stack, pots removed Fair Doors Timber boarded & painted Doors are recessed below arched heads & have fanlights over Fair Windows Painted timber Main tall 16 light sash has arched head & small round window over. Smaller 6 Fair light casements to side ranges

Shallow ramped entrance paths, 1 with galvanised rails.



#### Any other Comments

Porches/gates/path

Score Townscape 3 Important e.g.focal point

tarmac

Pea shingle &

Score Architecture 1 Typical of period

Score History 2 1840-1914

Score Archaeology 0 No archaeological value

Score Community 2 Importance to local community

Score Condition 1

Total Score 9 Extensions are significant but principal part of building remains unaltered

Description of Building Originally meeting rooms for St James Baptist Churchl (which is now Norwich Puppet

Theatre), now used as a Day Centre by the local community.



Poor

# George White Junior School, Silver Road

Area of City: Sewell Date of Survey: 15/04/2010 ID: 292

Approximate Date of Building: 1903 Type of Building: School

Feature	Building materials	Description	Condition
Walls	Red brick	4 blocks, central block has 6 bays with two central bays projecting with gable and lucan (2 lights) with glazed buff tiled name plaque over.	Good
Roof	Grey slate	Steeply pitched with red clay hips and some gables to cross ranges.	Good
Chimney/s	Brick	Large and elaborate stack with blind arcading to sides, string courses and moulded glazed tile capping, buff clay pot.	Good
Doors	Painted timber and glass	Modern glazed and painted doors	Good
Windows	Timber painted	3 light sashes with either 1:1 or 2:2. Polychrome stone and brick arched heads over.	Good
Porches/gates/path	Slate and timber	Good original railings to Crome Road and Churchill Road. Covered porches to some entrances.	Good



Any other Comments A large well-built school in a prominent position.

Score Townscape Important e.g.focal point

Score Architecture 3 Association with well known local architect or unusual design

Score History 2 1840-1914

No archaeological value 0 Score Archaeology

2 Score Community Importance to local community

Score Condition 3

Original condition **Total Score** 13

Description of Building A handsome multi-pavilioned Arts & Crafts building with similar buff glazed tile detailing to

Wensum Junior School (ID 138). Extending some distance to the rear, it takes advantage of

its hill-top position.



## St Mary Magdalene, Silver Road

Church, Chapel

Area of City: Sewell Date of Survey: 16/04/2010 ID: 287

Condition **Feature Building materials** Description Walls Flint rubble and brick and Walls are of flint cobbles with stone quoins and dressings to openings and Good

Approximate Date of Building: 1880-90?

knapped flint arches and buttresses. Openings have decorative knapped flint and red brick polychrome stone dressings arches

Red plain tiles Gabled with decorative red clay ridge. West gable has bellcote in stone and Good Roof

crucifix over.

Chimney/s

Type of Building:

Porches/gates/path

Doors Painted timber 2 west doors have brick and knapped flint arches over in deep stone reveals. Good

Windows Gothic style tracery, clear Central nave west window has stone tracery, 6 lights and stone mullions and glass and leaded lights leaded lights. Central porch window below is a clear glass modern replacement

> Flint, stone, plain Projecting porch or narthex has elaborate crenellated parapet and pairs of

tiles and glass doors flanking a central window with fine stone mouldings over.

Any other Comments A good example of Victorian Gothic architecture with a prominent bell-cote and mature trees in

front.

Score Townscape 3 Important e.g.focal point Score Architecture 2 Good example of period

Score History 2 1840-1914

Score Archaeology 0 No archaeological value

2 Score Community Importance to local community

Score Condition

Minor alterations or extension that can be reversed without affecting the character of the **Total Score** 11

building

Description of Building This fine church is set back from the road & is obscured by a row of trees, in summer.

Otherwise it would be a prominent landmark building. It has value for the local community.





Good

Good

# The Cottage Public House, 9 Silver Road

Area of City: Sewell Date of Survey: 16/04/2010 ID: 290

Public House, Brewery Approximate Date of Building: 1890-1910 Type of Building:

Feature	<b>Building materials</b>	Description	Condition
Walls	Brick and render	Painted brick with rendered and jettied upper storey. Jetty has timber ovolo moulding	Good
Roof	Plain tiles, red	Hipped and gabled roof with sprocketted eaves	Good
Chimney/s	Red brick and render	Square red brick with oversailing courses and 4 red clay pots. Twin flue on gable has 2 buff pots, rendered brick	Good
Doors	Painted timber and glass	1 glazed and boarded, 1 glazed with leaded lights and panels below. Both have stop-chamfered brick jambs	Good
Windows	Painted timber	3 good canted bays to upper storey, sashes 4:1. 2 large mullion type below with brick dressings and leaded lights in lozenge & block pattern.	Good



### Porches/gates/path

### Any other Comments

Positive Contribution or Group value Score Townscape 2

Score Architecture Typical of period

Score History 2 1840-1914

No archaeological value Score Archaeology 0

Score Community Importance to local community

Score Condition 2

Minor alterations or extension that can be reversed without affecting the character of the Total Score

building

Description of Building 3 bay roadside public house with jettied upper storey.



#### Former shoe factory, 217/219 corner Silver Road/Sprowston Road

Area of City: Sewell Date of Survey: 14/12/2009 ID: 235

Shop, Office, Factory Approximate Date of Building: 1907 Type of Building:

Condition Feature **Building materials Description** 

Walls Red brick and black Ornate brick wall in 8 bays with recessed panels between implied piers with flat

buttresses. Red brick pediment with brick balls, terracotta details & datestone engineering

Tiles New roof, modern pantiles. Moulded brick dentilled cornice below gutters Good Roof

Chimney/s Red brick One small disused chimney stack on each end of the building.

Doors Timber & glass Modern replacements.

Windows Timber frames 8 upper windows. All appear original.

Porches/gates/path

Former shoe factory then city council tram depot offices, now used by various retailers. Original Any other Comments

building facade still intact and unaltered.

Score Townscape Positive Contribution or Group value

Score Architecture Typical of period

Score History 1840-1914

0 Score Archaeology No archaeological value

Score Community Importance to local community

2 Score Condition

Minor alterations or extension that can be reversed without affecting the character of the **Total Score** 

building

The building was originally built as a shoe factory (1907) for Thomas Mann Wholesale Boot Description of Building

and Shoe manufacturers. The Tram Depot and Workshops (since demolished) were next to this factory, exact date not known but early 20th century. The factory changed its name over the years and somewhere between 1924 and 1931 the building was occupied by the Tram

company as Offices.





Good

## **Pavilion, Sloughbottom Park**

Area of City: Mile Cross Date of Survey: 02/09/2009 ID: 249

Type of Building: Public Service, Utility Approximate Date of Building: 1929/1932

Feature Building materials Description Condition

Walls Sandstone blocks (or Ashlar Fairly good

concrete)

Roof Slate On roof leading back from pediment. Either side roof is flat but not visible. Reasonable state

Chimney/s

Doors Metal? Steel clad externally and padlocked Inappropriate, but do secure the building

Windows Casement Small glass panes

Porches/gates/path Porch Pediment, grouped ionic columns wrapped around front of the building and Fairly good

halfway down each side (concrete columns?)

Any other Comments

Score Townscape 3 Important e.g.focal point

Score Architecture 3 Association with well known local architect or unusual design

Score History 1 1914-1945

Score Archaeology 0 No archaeological value


Score Community 2 Importance to local community

Score Condition 2

Total Score 11 Minor alterations or extension that can be reversed without affecting the character of the

building

Description of Building A Captain Sandys Winsch building in classical style.



## Bridge over old railway line, Southwell Road

Date of Survey: Area of City: Lakenham ID: 54

Type of Building: Bridge Approximate Date of Building: 1849

**Building materials Feature** Description Condition

Walls Brick, red with buff brick Wide arches carry Southwell Rd over Brazen Gate, piers have wide plinths Fair

> arches above pavement level.

Roof

Chimney/s

Doors

Windows

Porches/gates/path

Any other Comments

Score Townscape 2 Positive Contribution or Group value

Score Architecture Typical of period

Score History 2 1840-1914

Score Archaeology 0 No archaeological value

Score Community 2 Importance to local community

Score Condition 3

Original condition 10 **Total Score** 

Description of Building Brick built railway bridge of 3 arches, a dominant feature in this area.





### The Marlborough Arm Public House, 43 Spencer Street

Date of Survey: 15/04/2010 ID: 293 Area of City: Sewell

Approximate Date of Building: 1880 - 1910 Type of Building: Public House, Brewery

**Building materials** Condition **Feature Description** Walls Red brick, render and Decorative brick details to doors and windows: projecting string course at first Good close studding floor, doors have egg and dart and dentils and reeded pilasters Closed eaves and gables with close studding, jettied with barge boards. Good Roof Red pantiles Decorative ridge and finials. Chimney/s Red brick Two with multiple pots Good Glass and painted timber Glazed above timber panels Good Doors

Windows Painted timber Various. One has large arched head with brick hood mould with floral design in Good

spandrels. Other sashes 16:1, 2:2 and 8: 2.

#### Porches/gates/path

Any other Comments A prominent corner public house with good brick detailing. Arts and Crafts style makes this

more distinctive in a typical Norwich terraced back street.

Score Townscape Important e.g.focal point Score Architecture 2 Good example of period

2 Score History 1840-1914

Score Archaeology 0 No archaeological value

Score Community 2 Importance to local community

Score Condition 2

Minor alterations or extension that can be reversed without affecting the character of the **Total Score** 11

building

**Description of Building** 





## St George's Catholic Church, Sprowston Road

Area of City: Sewell Date of Survey: 27/11/2009 ID: 226

Church, Chapel Approximate Date of Building: 1962 Type of Building:

Condition **Feature Building materials** Description Walls Buff brick Buff coloured, tall modern church. Plain apart from four pilasters between Good windows and arcading at west end.

Roof Grey tiles Simple roof in concrete tiles. Stone cross on each gable end. Good

Chimney/s

Timber Double panelled timber door behind arcaded porch in west end Good Doors

Windows 3 transomed lancets in Good 3 transomed lancets in west end, other windows single lancets or pairs.

> west end, other windows single lancets or pairs. Stone surrounds

Porches/gates/path Brick Recess behind arcade forms 'foyer' to church on west end.

Any other Comments Plain buff brick, fine large S gable window. Arcaded entrance. Architect A J Chaplin. Mentioned

in Pevsner

Score Townscape 3 Important e.g.focal point

Score Architecture Association with well known local architect or unusual design

Score History 0 Post 1945

Score Archaeology No archaeological value

Score Community 2 Importance to local community

Score Condition 3

Original condition **Total Score** 11

Description of Building This church's scale makes it an important local landmark, as well as a community resource.

The architect is well known locally.



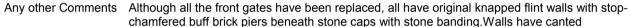


## 1&3,3a&5,2&4,6&8 St Bartholomews Close

Date of Survey: 21/12/2011 Area of City: Heigham ID: 376

Type of Building: House Approximate Date of Building: 1880

Feature	<b>Building materials</b>	Description	Condition
Walls	Red brick	Walls have polychrome arches above doors & windows in moulded brick. Egg & dart & dentils below eaves,& dentils below bay cills. Buff brick banding at window heads & below first floor cills and at door height on ground floor	Good
Roof	Grey slate	Hipped	Good
Chimney/s	Red Brick	Single square stack, oversailing courses & multiple clay pots	Good
Doors	Timber	Doors are replacements, panelled or part glazed	Good
Windows	Timber (UPVC Nos.2&4)	Sashes have arched heads with 6 lights with 2 larger central lights, except Nos 2 & 4 with plain 2 light Casements(UPVC)	Good
Porches/gates/path	Brick doorcases	Decorative hood mouldings & pilasters with brick corbels over	Good



engineering brick cappings

Score Townscape Positive Contribution or Group value

Score Architecture Good example of period

Score History 1840-1914

Score Archaeology 0 No archaeological value

Score Community No importance

2 Score Condition


Minor alterations or extension that can be reversed without affecting the character of the Total Score

building

Description of Building This Close retains eight of its original twelve houses; the four nearest the church having been

rebuilt after WW2 damage as two detached houses, when the church was also bombed.





#### 9-19 St James' Close

Area of City: Thorpe Date of Survey: 10/10/2010 ID: 338

Type of Building: Housing Approximate Date of Building: 1920 - 30

Feature	<b>Building materials</b>	Description	Condition
Walls	Brick	Red brick with brick-on-end lintels above windows and raised brick quoins	Good
Roof	Tiles	Shallow pitch pantiled roof, black	Good
Chimney/s	Brick stacks	Two large stacks with four pots apiece/ eight flats	Good
Doors	Timber/glass	Original doors with glass panels and windows to either side. Each doorway serves four flats.	Good
Windows	Timber	Many original timber sashes remain. Bay windows to ground and first floors	Good
Porches/gates/path	Canopy walls	Above front doors - cantilevered concrete. Good brick boundary walls	Good



Score Townscape 2 Positive Contribution or Group value

Score Architecture 2 Good example of period

Score History 1 1914-1945

Score Archaeology 0 No archaeological value

Score Community 0 No importance

Score Condition 3

Total Score 8 Original condition

Description of Building





#### The Jubilee Tavern Public House, 26 St Leonard's Road

Area of City: Thorpe Date of Survey: 08/04/2010 ID: 318

Public House, Brewery Approximate Date of Building: 1887 Type of Building:

. )		,	•	
Feature	Building	g materials	Description	Condition
Walls	Brick		Red brick with ornate 'rose' and buff brick cornice	Good
Roof	Concrete	tiles	Splayed hip at corner.	Good
Chimney/s	s Brick		2 chimney stacks, capped - no pots	Good
Doors	Timber/g	ass	New	Good
Windows	Timber		Original sash windows surrounds although glass in 2 large single panes - not original. Large windows either side of front door sand-blasted - Bullards Anchor Brewery	Good
Porches/g	gates/path Stone		Stone step. Ornate stone porch - moulded cornice- rose medallions. Rendered stone painted black and cream.	Good



Any other Comments 
Corner public house. Interesting plaque above front door denoting Queen Victoria's Jubilee. Hence the name. Traded as Hanover House from 1982 - 1986, then renamed back to Jubilee

from 1987.

Score Townscape Important e.g.focal point

Score Architecture Typical of period

1840-1914 Score History


No archaeological value Score Archaeology

Score Community Importance to local community

Score Condition 3

Original condition **Total Score** 11

Description of Building A representative back-street corner Public House.



#### Belle Vue Public House, 46 St Phillip's Road

Date of Survey: 12/05/2009 Area of City: Heigham ID: 117

Type of Building: Public House, Brewery Approximate Date of Building: 1880

**Feature Building materials** Condition Description Walls Painted cream render Black brick quoins Good Roof Grey slate Hipped Good Chimney/s Brick 2 stacks Good Timber, painted & Glazed Doors Corner door set back to form splay, fanlight over Good Good

Windows Painted timber Sashes to 1st floor, triple display windows with arched heads, each side of

door.

Porches/gates/path Tables next pavement

Any other Comments Street corner pub with beer garden at back. Additional room with similar windows on Stafford

Street

Positive Contribution or Group value Score Townscape 2

Score Architecture Typical of period

Score History 2 1840-1914

Score Archaeology 0 No archaeological value

Score Community 2 Importance to local community

Score Condition

Extensions are significant but principal part of building remains unaltered **Total Score** 8

Description of Building A prominent back-street corner PH.





#### 21 The Avenues

Area of City: Golden Triangle Date of Survey: 19/05/2009 ID: 143

Type of Building: Housing Approximate Date of Building: 1930s

Feature Building materials Description Condition

Walls Red brick

Roof Plain small tiles Hipped with lean-to at rear. Oversailing eaves with paired timber dentils

Chimney/s 2 with stone dressings Original round pots

Doors Glazed and panelled Central entrance door

Windows White painted sash 5 upper, 4 lower. Georgian style, 6:6 sashes

Porches/gates/path Open porch with Wooden gate and gravel path

stone broken pediment

Any other Comments Detached house loosely based on Queen Anne style

Score Townscape 2 Positive Contribution or Group value

Score Architecture 2 Good example of period

Score History 1 1914-1945

Score Archaeology 0 No archaeological value

Score Community 0 No importance

Score Condition 3

Total Score 8 Original condition

Description of Building A good representative example of a detached house from this period.





#### Harbour House, 126 Thorpe Road

Area of City: Thorpe Date of Survey: 28/11/2010 ID: 360

Shop, Office, Factory Approximate Date of Building: 1950s Type of Building:

**Feature Building materials Description** Condition Walls Brick Plain rectangular building, red brick, Flemish bond. Symmetrical with central Excellent access. Stone pediment with panels below windows

Flat Parapet walls hide flat roof. Narrow stone capping to parapet. Roof

Chimney/s n/a

Doors Glazed metal double Entrance surrounded by quality stone panels with reeded corners Modern replacements

doors

Windows

opening panel

Steel vertical swivelling Crittall windows of unusual design; the whole building is dependent on this very

well proportioned fenestration pattern. Stone surrounds

Porches/gates/path Simple concave canopy above entrance supported on square brick columns -Canopy porch

may be later.

Any other Comments This is an unusual and beautifully proportioned building, built as HQ for the AA in the Eastern

Region. Windows are very fine examples of their period. Note taller ground floor windows.

Similar architectural style to Bonds? John Lewis.

Score Townscape 2 Positive Contribution or Group value

Score Architecture 3 Association with well known local architect or unusual design

Score History Post 1945

0 Score Archaeology No archaeological value

Score Community 0 No importance

Score Condition 3

Original condition **Total Score** 

Description of Building





Appear to be in good condition, though PP

[have?] requested to replace them

Good

#### Jonathan Scott Hall, Thorpe Road

Area of City: Thorpe Date of Survey: 07/04/2010 ID: 312

Approximate Date of Building: 1902 Type of Building: Shop, Office, Factory

**Building materials** Condition **Feature** Description Walls Brick/Re-constituted Stone Red brick - stone surrounds. Ornate carved front with large golden lettering-Good

words 'Jonathan Scott Hall'. Ornate features in stone all over the building.

Good Roof Slate Grev

Chimney/s None

Doors Replaced Inner entrance modernised

Good Windows Stone/glass Gothic ecclesiastical stone window frames - arched

Porches/gates/path stone/granite Gothic triple arched stone porch - 3 granite pillars. Tiled steps to covered Good

entrance

Any other Comments Ornate former chapel, now offices. The building was sympathetically restored approx 15 years

ago by Peter Codling Architects. The scroll over the entrance has been altered.

Primitive Methodist Chapel. 1902. architect A F Scott. (Jonathan's son) Jonathan was the original Scott of Lambert Scott and Innes. He was a Primitive Methodist minister of Thorpe

Hamlet 1823 - 1900.

Score Townscape 3 Important e.g.focal point

Score Architecture Association with well known local architect or unusual design

Score History 1840-1914

Score Archaeology No archaeological value


Score Community 0 No importance

Score Condition

Extensions are significant but principal part of building remains unaltered **Total Score** 

Description of Building One of 2 Chapels designed by AF Scott in Norwich (see also ID 140 Potters House Church,

Dereham Road)





# Wensum Junior School, Turner Road/Waterworks Road

Area of City: Heigham Date of Survey: 30/05/2009 ID: 138

Approximate Date of Building: 1900 Type of Building: School

Feature	<b>Building materials</b>	Description	Condition
Walls	Brick, red	brick with buff terracotta interlocking dressings & name plaques, 'Infants', 'Girls', & 'Boys'	Good
Roof	Slate	With bellcote & ventilators	Good
Chimney/s	Brick	Gable end stacks with terracotta decoration	Good
Doors	Timber	All original	Good
Windows	Timber framed	Tall, multi-paned, 2 gabled dormer roofs over	Good
Porches/gates/path	Brick, steel	Rebuilt brick posts with black steel railings	Good



Any other Comments Much original work, including doors, windows & rainwater goods in good condition.

Score Townscape 3 Important e.g.focal point

Score Architecture 3 Association with well known local architect or unusual design

Score History 1840-1914

Score Archaeology No archaeological value

Score Community 2 Importance to local community

Score Condition 3

Original condition **Total Score** 13

Description of Building Very large school, multi-pavilioned in an elevated position. Handsome beautifully detailed

Arts & Crafts building with unusual buff terracotta detailing. Teacher's/Caretaker's house

behind in same style.



## 106-120 (even) Unthank Road

Area of City: Golden Triangle Date of Survey: 02/06/2010 ID: 320

Type of Building: Housing Approximate Date of Building: 1870s

**Building materials** Condition **Feature** Description

Good. Seems original except for one Walls Red brick Flemish bond

rebuilt

Roof Black slate pantiles at rear Hipped ends Good

Chimney/s Brick Some extended stacks Good

Doors Timber panelled & glazed Fanlight above and four glass panels Good

Windows **Timber Painted** Gabled dormers on 3rd floor, sash & bays on ground floor,1st floor ironwork Good

balustrades to parapet above bays. Some modern replacements

Porches/gates/path White with step Plain architrave with Corinthian pilasters All appear unchanged and reasonable

condition.

Any other Comments One bay rebuilt with ironwork missing

2 Score Townscape Positive Contribution or Group value

Score Architecture 2 Good example of period

Score History 1840-1914

Score Archaeology No archaeological value

Score Community No importance

Score Condition 2

Minor alterations or extension that can be reversed without affecting the character of the Total Score

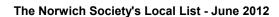
building

Description of Building Good early 19th century terrace. Hillside position. 4 storeys including semi-basement & attic

Lucans.







# 124-130 (even) Unthank Road

Area of City: Golden Triangle Date of Survey: 02/06/2010 ID: 321

Housing Approximate Date of Building: 1890s Type of Building:

Condition Feature **Building materials Description** Walls Buff brick, Costessey white Solid, imposing terrace block Fair

Roof Plain tiled, red Pairs of alternating gabled and hipped bays Good

Chimney/s Large multi stacks On ridge

Doors Timber panels Upper panel originally glazed, some now filled in Fair, some original

Painted timber & upvc Casement windows above and sash below Windows Fair, some original

Porches/gates/path Recessed stilted Small space in front, some gardens arch- steps leading

Any other Comments Terrace, four storeys including semi-basement, between York & Gloucester streets, divided into

The terrace was built by Alfred Hubbard, a Norwich architect.

Score Townscape Positive Contribution or Group value

2 Score Architecture Good example of period

Score History 2 1840-1914

Score Archaeology 0 No archaeological value

Score Community No importance

Score Condition 2

Minor alterations or extension that can be reversed without affecting the character of the **Total Score** 

building

Description of Building Terrace with two central gabled bays & two flanking bays with gablet roofs which turn the

corners at each end & return with gabled ends, & a shop at the south corner. This terrace

helps define the character of the area.





### Coach and Horses Public House, 1 Union Street

Area of City: Golden Triangle Date of Survey: 28/02/2009 ID: 100

Type of Building: Public House, Brewery Approximate Date of Building: 1860

FeatureBuilding materialsDescriptionConditionWallsBrickRendered

Roof Pantiles Good

Chimney/s Brick 1 central small stack left

Doors Timber & glazed Replacements Good

Windows Timber, painted Various, narrow 4:4 or 6:6 sashes above, 2 small & 1 large bowed below Good

-2 X thin shape 8 pane

Interesting ground floor rounded X 2 - not original?

Porches/gates/path Wooden porch Ornate painted green and white (probably not original) Broken pediment over

front door

Any other Comments Public House. Originally 3 cottages.

Score Townscape 2 Positive Contribution or Group value

Score Architecture 2 Good example of period

Score History 2 1840-1914

Score Archaeology 0 No archaeological value

Score Community 2 Importance to local community


Score Condition 1

Total Score 9 Extensions are significant but principal part of building remains unaltered

Description of Building A distinctive back-street pub, the only surviving building of its age in the area. (Probably much

altered since it was three cottages but worth listing.)





## Mad Moose Public House, 2 Warwick Street

Area of City: Golden Triangle Date of Survey: 26/08/2009 ID: 170

Type of Building: Public House, Brewery Approximate Date of Building: Late 1800s

Condition **Feature Building materials Description** Walls Brick painted throughout. Flemish bond with many details including a string course Excellent

and shaped brickwork around window openings.

Roof Slate Decorative clay ridged tiles oversailing eaves with paired dentils Excellent

Chimney/s Brick/glazed pots Tall stacks with arched brickwork details Excellent

Doors Timber/glass Good

Windows Timber Mixed styles including sash. Good

Porches/gates/path Flagstone/tarmac Not original

paths

Any other Comments Small balcony on Warwick Street side, former Warwick Arms, excellent example of a fine, large

corner pub of this era.

Score Townscape 3 Important e.g.focal point

Score Architecture 2 Good example of period

Score History 2 1840-1914

Score Archaeology 0 No archaeological value

Score Community Importance to local community


2 Score Condition

Minor alterations or extension that can be reversed without affecting the character of the **Total Score** 11

building

Description of Building This Public House's size & position make it a prominent local landmark.





#### **Duke of Wellington Public House, 91-93 Waterloo Road**

Description

Area of City: Sewell Date of Survey: 15/11/2009 ID: 197

Public House, Brewery Approximate Date of Building: 1859 Type of Building:

Walls Red brick with white No obvious extensions, a good continuous façade.

pointing

Roof Red pantiles hipped splayed roof over door

Chimney/s Brick stacks and buff clay 2 tall stacks

**Building materials** 

pots

Doors Timber& glass, painted Splayed entrance with sign above

Windows Timber, painted Upstairs sash, downstairs casement

Porches/gates/path N/A

**Feature** 

Any other Comments Licence first issued 1937 as The Iron Duke, following period from 1859 - 1937 when it had been

an off-licence (Waterloo Stores). Change of name in 2002.

Score Townscape 2 Positive Contribution or Group value

Score Architecture Good example of period

Score History 1914-1945

Score Archaeology No archaeological value

Score Community 2 Importance to local community

Score Condition 2

Minor alterations or extension that can be reversed without affecting the character of the **Total Score** 

building

Description of Building A representative back street corner Public House.

Condition





#### Eastgate Lodge, Waterworks Road

Area of City: Heigham Date of Survey: 30/05/2009 ID: 137

Public Service, Utility Type of Building: Approximate Date of Building: 1850's

**Building materials** Condition **Feature Description** Walls Brick Polychrome brick dressings at corners & to window arches Good Roof Slate Grey, pitched, with stone copings to gables Good Chimney/s Good

Doors Timber Good

Timber Good Windows 2 pairs of tall arch-headed sashes below with smaller sashes above

Porches/gates/path

Probably used as offices for waterworks. Unexpected Wensum Nature Reserve tucked away. Any other Comments

Public Access

Score Townscape 2 Positive Contribution or Group value

2 Score Architecture Good example of period

Score History 2 1840-1914

Score Archaeology 0 No archaeological value

Score Community 2 Importance to local community

Score Condition

Minor alterations or extension that can be reversed without affecting the character of the Total Score 10

building

Description of Building The waterworks complex defines the character of this area, & is part of Norwich's 19th

Century civil engineering history. This fine building is the most visible from the road.





#### **Pump House, 1 Waterworks Road**

Date of Survey: 12/02/2011 Area of City: Heigham ID: 365

Public Service, Utility Approximate Date of Building: 1851 Type of Building:

**Feature Building materials Description** Condition Walls Entrance framed by implied brick piers with black & white brick dressings rising Red brick Good

from a plinth, & around doors & windows.

Roof Hipped with octagonal cupola with lead roof & ball finial Good Grey slate

Chimney/s N/a

Timber painted & glazed Good Doors Doors have tall arched head with both glazed panels & fanlight over

panels over

Windows Timber, painted windows are sympathetic replacements Good

Porches/gates/path stone steps

Any other Comments This fine 19th Century Pump House is still in use & sits beside its later & larger version.

Score Townscape 2 Positive Contribution or Group value

2 Score Architecture Good example of period

2 Score History 1840-1914

Score Archaeology 0 No archaeological value

Score Community 2 Importance to local community

Score Condition 2

Minor alterations or extension that can be reversed without affecting the character of the **Total Score** 10

building

Description of Building An important part of Norwich's 19th Century Civil engineering history.





#### **Pump House, 2 Waterworks Road**

Area of City: Heigham Date of Survey: 12/02/2011 ID: 367

Type of Building: Public Service, Utility Approximate Date of Building: 1907

Feature	Building materials	Description	Condition
Walls	Red brick & stone mouldings	Main façade has implied brick piers rising from a stone plinth.	Good
Roof	Grey slate	with deeper eaves on console brackets & n octagonal louvred cupola with leaded roof & ball finial	Good
Chimney/s	N/a		
Doors	Timber, painted	Round arched entrance set forward from the façade under a triangular pediment with a date plaque & stone relief of a water nymph. There are stone dressings & hood moulds as well as polychrome dressings to the arch	Good

over wider single windows, all with stone hood moulds & details.

Pair of windows have stone mouldings over, south windows are two sets of 3

Porches/gates/path Good Stone steps 2 flights have low walls with wide stone copings & steel handrails

Any other Comments A more recent single storey extension in a lighter brick, in the same style, sits to the south of

this building.

Timber, painted

Score Townscape 2 Positive Contribution or Group value

Score Architecture Good example of period

Score History 2 1840-1914

Score Archaeology No archaeological value

Score Community Importance to local community

Score Condition


Windows

Extensions are significant but principal part of building remains unaltered **Total Score** 

Description of Building An early 20th Century pump house, echoing the style of the smaller earlier building, &

reflecting the growth of the City at this time.





Good





www.thenorwichsociety.co.uk