

1 G - 05 - West Elevation
Scale 1:100

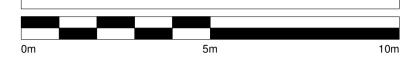
Contractors and consultants are not to scale dimensions from this drawing

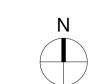
Reproduced by permission of Ordnance Survey on behalf of HMSO © CROWN COPYRIGHT and database right 2008 All rights reserved Ordnance Survey Licence number AL 1000 22432 Broadway Malyan

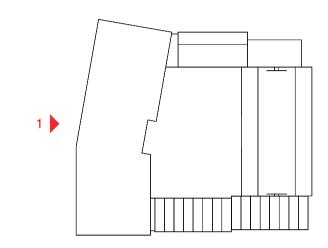
The survey information shown on this drawing is based on a topographical survey prepared by a third party and Broadway Malyan Limited accept no responsibility for the accuracy or completeness of the survey.

Drawings to be read in conjunction with the associated Design & Access Statement, associated consultant desin team documents & reports and landscape information

Landscape shown is for illustrative purposes only. For detailed landscape information, please refer to the landscape information & documents.







 D0-2
 30.06.22
 Issued For Planning

 D0-1
 31.02.22
 Issued For Planning

BroadwayMalyan[™]

4 Pear Place London SE1 8BT

T: +44 (0)20 7261 4200 F: +44 (0)20 7261 4300 E: Lon@BroadwayMalyan.com

www.BroadwayMalyan.com

Weston Homes

oject

Anglia Square Norwich

Description

Elevations Block G

Charles

For Planning

Scale Drawn By
1:100@A1 OR

Job Number Drawing Number

Drawing Number Revision ZG-XX-DR-A-05-0303 D0-2

31.03.22

Original size 100mm @ A1 Copyright Broadway Malyan Limited