



Drawings to be read in conjunction with the associated Design & Access Statement, associated consultant desin team documents & reports and landscape information



All figures and areas are approximate only and subject to statutory constraints, detail design & design development

Services Design: Subject to services input & coordination

Fire Strategy: Subject to fire input & coordination

Land Ownerd by CT to be subject to separate application for part of the Mobility Hub

- Applcation Boundary (All Blocks) and public

- Detailed Application (Block A,B,C,D,M,KL &



Block plan on proposed layout

31.03.22



















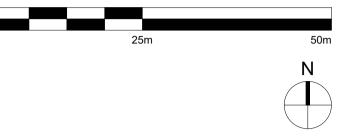


Reproduced by permission of Ordnance Survey on behalf of HMSO © CROWN COPYRIGHT and database right 2008 All rights reserved Ordnance Survey Licence number AL 1000 22432 Broadway Malyan

The survey information shown on this drawing is based on a topographical survey prepared by a third party and Broadway Malyan Limited accept no responsibility for the accuracy or completeness of the survey.

Drawings to be read in conjunction with the associated Design & Access Statement, associated consultant desin team documents & reports and landscape information

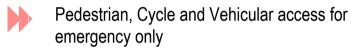
Landscape shown is for illustrative purposes only. For detailed landscape information, please refer to the landscape information & documents.



General Notes

All figures and areas are approximate only and subject to statutory constraints, detail design & design development **Structural Design:** Subject to structural input & coordination Services Design: Subject to services input & coordination Fire Strategy: Subject to fire input & coordination









Amended Vehicular Access into site

Hybrid Application Boundary

Land Owner by CT

Outline Application Boundary



BroadwayMalyan^{вм}

4 Pear Place London SE1 8BT

T: +44 (0)20 7261 4200 F: +44 (0)20 7261 4300 E: Lon@BroadwayMalyan.com

www.BroadwayMalyan.com

Weston Homes

Anglia Square

Norwich

Parameter Plans

Architecture Access

WORK-IN-PROGRESS

1:500@A1 BM Drawing Number

> AO1-PP-300 D0-2

15.07.22

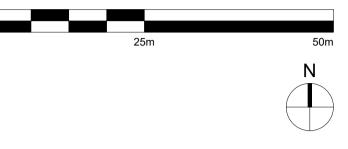


Reproduced by permission of Ordnance Survey on behalf of HMSO © CROWN COPYRIGHT and database right 2008 All rights reserved Ordnance Survey Licence number AL 1000 22432 Broadway Malyan

The survey information shown on this drawing is based on a topographical survey prepared by a third party and Broadway Malyan Limited accept no responsibility for the accuracy or completeness of the survey.

Drawings to be read in conjunction with the associated Design & Access Statement, associated consultant desin team documents & reports and landscape information

Landscape shown is for illustrative purposes only. For detailed landscape information, please refer to the landscape information & documents.



General Notes

All figures and areas are approximate only and subject to statutory constraints, detail design & design development **Structural Design:** Subject to structural input & coordination Services Design: Subject to services input & coordination Fire Strategy: Subject to fire input & coordination

Footprint of Development zones

- Development zones (excludes balcony and canopy zones).

Footprints for outline (Blocks J,G,H,E, E/F & F) shown are based on +/- 1.0m

- Site B - Area 0.27 ha

- Site C - Area 0.13 ha

- Detailed Application (Block A,B,C,D,M,KL & J3) and public realm - Area 2.25ha

- Application Boundary (All Blocks) and public realm - Area 4.65ha

— Hybrid Application Boundary

Land Owner by CT

— Outline Application Boundary





BroadwayMalyan^{вм}

4 Pear Place London SE1 8BT

T: +44 (0)20 7261 4200 F: +44 (0)20 7261 4300 E: Lon@BroadwayMalyan.com

www.BroadwayMalyan.com

Weston Homes

Anglia Square

Norwich

Parameter Plans

Architecture

Development Parcel

WORK-IN-PROGRESS

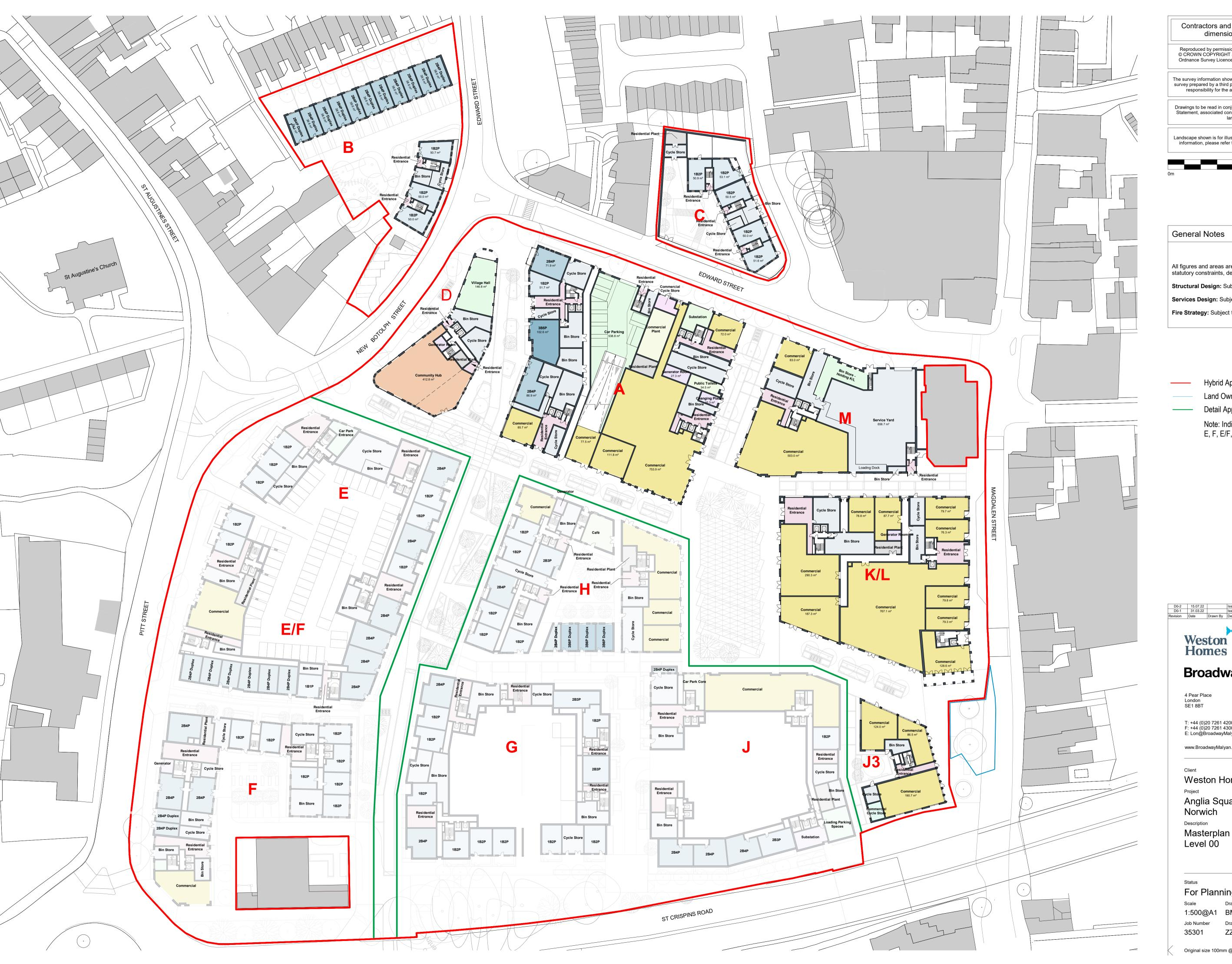
1:500@A1 BM

Job Number **Drawing Number** AO1-PP-400

15.07.22

D0-2



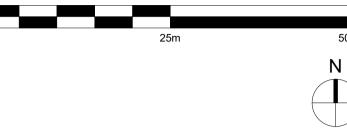


Reproduced by permission of Ordnance Survey on behalf of HMSO © CROWN COPYRIGHT and database right 2008 All rights reserved Ordnance Survey Licence number AL 1000 22432 Broadway Malyan

The survey information shown on this drawing is based on a topographical survey prepared by a third party and Broadway Malyan Limited accept no responsibility for the accuracy or completeness of the survey.

Drawings to be read in conjunction with the associated Design & Access Statement, associated consultant desin team documents & reports and landscape information

Landscape shown is for illustrative purposes only. For detailed landscape information, please refer to the landscape information & documents.



General Notes


All figures and areas are approximate only and subject to statutory constraints, detail design & design development **Structural Design:** Subject to structural input & coordination Services Design: Subject to services input & coordination Fire Strategy: Subject to fire input & coordination

Hybrid Application Boundary

Land Owned by CT

Detail Application Boundary

Note: Indicative Outline Buildings: E, F, E/F, G, H & J shown faded



BroadwayMalyan[™]

4 Pear Place London SE1 8BT

T: +44 (0)20 7261 4200 F: +44 (0)20 7261 4300 E: Lon@BroadwayMalyan.com

www.BroadwayMalyan.com

Weston Homes

Anglia Square

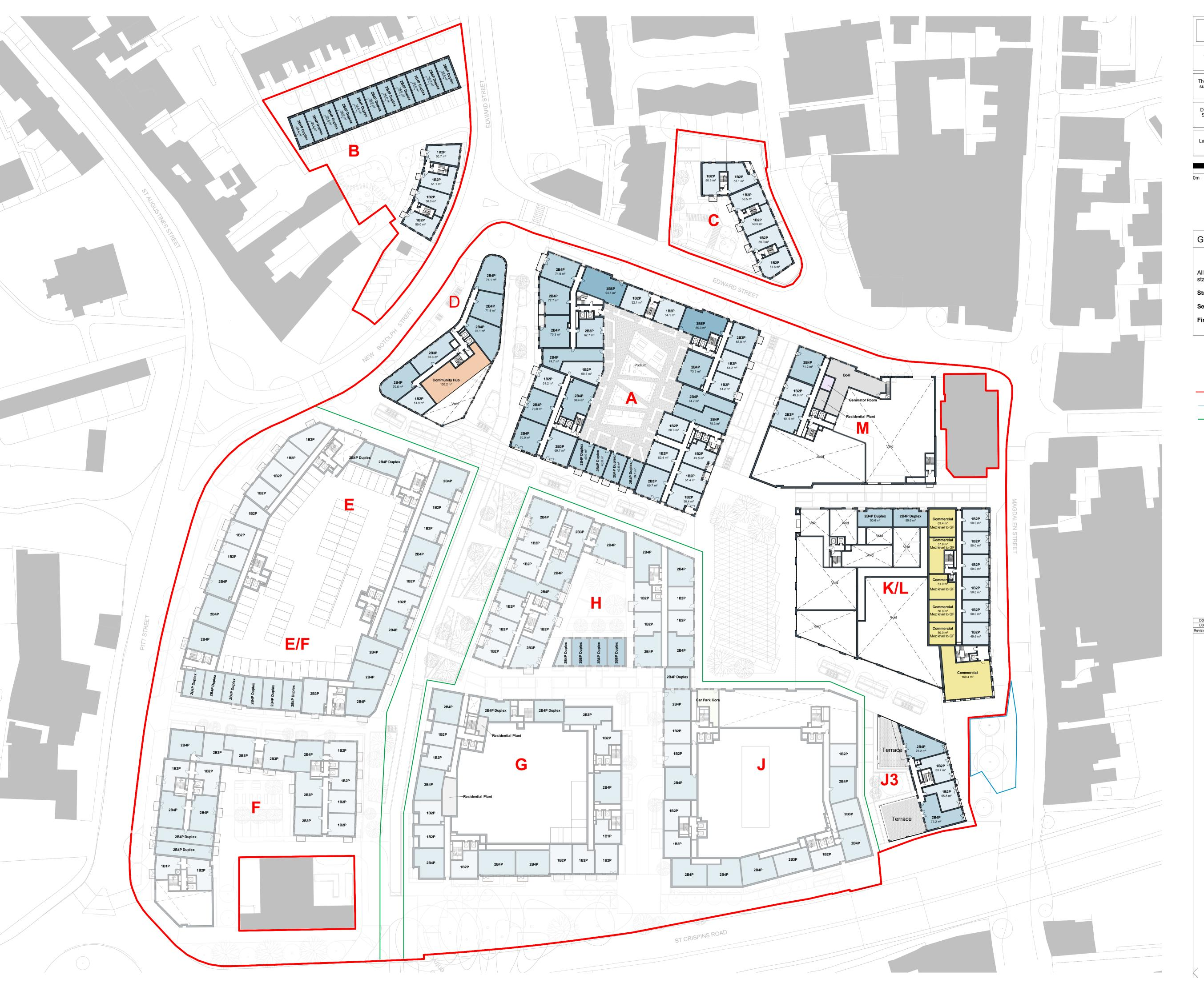
Norwich

Masterplan Level 00

For Planning

1:500@A1 BM

15.07.22 ZZ-00-DR-A-01-0100 D0-2



Reproduced by permission of Ordnance Survey on behalf of HMSO © CROWN COPYRIGHT and database right 2008 All rights reserved Ordnance Survey Licence number AL 1000 22432 Broadway Malyan Limited

The survey information shown on this drawing is based on a topographical survey prepared by a third party and Broadway Malyan Limited accept no responsibility for the accuracy or completeness of the survey.

Drawings to be read in conjunction with the associated Design & Access Statement, associated consultant desin team documents & reports and landscape information

Landscape shown is for illustrative purposes only. For detailed landscape information, please refer to the landscape information & documents.



General Notes

All figures and areas are approximate only and subject to statutory constraints, detail design & design development Structural Design: Subject to structural input & coordination Services Design: Subject to services input & coordination Fire Strategy: Subject to fire input & coordination

Hybrid Application Boundary

Land Owned by CT

— Detail Application Boundary

Note: Indicative Outline Buildings: E, F, E/F, G, H & J shown faded



BroadwayMalyan^{вм}

(b·je)

4 Pear Place London SE1 8BT

T: +44 (0)20 7261 4200 F: +44 (0)20 7261 4300 E: Lon@BroadwayMalyan.com

www.BroadwayMalyan.com

Weston Homes

Anglia Square

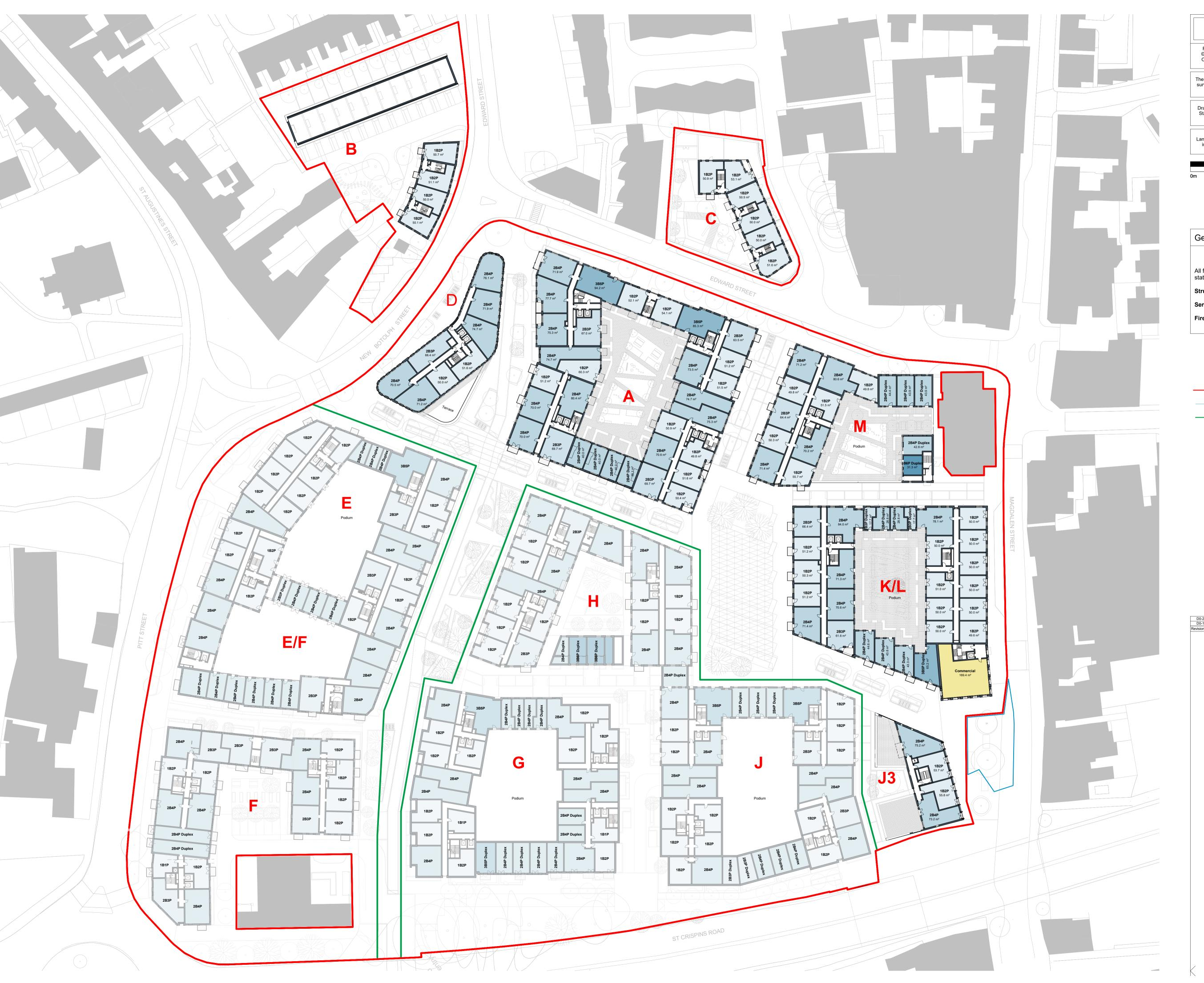
Norwich

Masterplan Level 01

For Planning

1:500@A1 BM

15.07.22 ZZ-01-DR-A-01-0101 D0-2




Reproduced by permission of Ordnance Survey on behalf of HMSO © CROWN COPYRIGHT and database right 2008 All rights reserved Ordnance Survey Licence number AL 1000 22432 Broadway Malyan Limited

The survey information shown on this drawing is based on a topographical survey prepared by a third party and Broadway Malyan Limited accept no responsibility for the accuracy or completeness of the survey.

Drawings to be read in conjunction with the associated Design & Access Statement, associated consultant desin team documents & reports and landscape information

Landscape shown is for illustrative purposes only. For detailed landscape information, please refer to the landscape information & documents.



General Notes

All figures and areas are approximate only and subject to statutory constraints, detail design & design development Structural Design: Subject to structural input & coordination Services Design: Subject to services input & coordination Fire Strategy: Subject to fire input & coordination

Hybrid Application Boundary

Land Owned by CT

— Detail Application Boundary

Note: Indicative Outline Buildings: E, F, E/F, G, H & J shown faded





BroadwayMalyan^{вм}

4 Pear Place London SE1 8BT

T: +44 (0)20 7261 4200 F: +44 (0)20 7261 4300 E: Lon@BroadwayMalyan.com

www.BroadwayMalyan.com

Weston Homes

Project Anglia Square Norwich

Masterplan Level 02

For Planning

15.07.22 1:500@A1 BM ZZ-02-DR-A-01-0102 D0-2



Reproduced by permission of Ordnance Survey on behalf of HMSO © CROWN COPYRIGHT and database right 2008 All rights reserved Ordnance Survey Licence number AL 1000 22432 Broadway Malyan Limited

The survey information shown on this drawing is based on a topographical survey prepared by a third party and Broadway Malyan Limited accept no responsibility for the accuracy or completeness of the survey.

Drawings to be read in conjunction with the associated Design & Access Statement, associated consultant desin team documents & reports and landscape information

Landscape shown is for illustrative purposes only. For detailed landscape information, please refer to the landscape information & documents.



General Notes

All figures and areas are approximate only and subject to statutory constraints, detail design & design development

Structural Design: Subject to structural input & coordination

Services Design: Subject to services input & coordination

Fire Strategy: Subject to fire input & coordination

Hybrid Application Boundary

Land Owned by CT

— Detail Application Boundary

Note: Indicative Outline Buildings: E, F, E/F, G, H & J shown faded

2 15.07.22 Issued For F 1 31.03.22 Issued For F





BroadwayMalyan[™]

4 Pear Place London SE1 8BT

T: +44 (0)20 7261 4200 F: +44 (0)20 7261 4300 E: Lon@BroadwayMalyan.com

www.BroadwayMalyan.com

Weston Homes

Project

Anglia Square

Norwich

Masterplan
Level 03

Status
For Planning

Scale Drawn By Date

1:500@A1 BM 15.07.22

35301 ZZ-03-DR-A-01-0103 D0-2

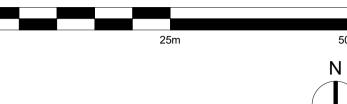


Reproduced by permission of Ordnance Survey on behalf of HMSO © CROWN COPYRIGHT and database right 2008 All rights reserved Ordnance Survey Licence number AL 1000 22432 Broadway Malyan Limited

The survey information shown on this drawing is based on a topographical survey prepared by a third party and Broadway Malyan Limited accept no responsibility for the accuracy or completeness of the survey.

Drawings to be read in conjunction with the associated Design & Access Statement, associated consultant desin team documents & reports and landscape information

Landscape shown is for illustrative purposes only. For detailed landscape information, please refer to the landscape information & documents.



General Notes

All figures and areas are approximate only and subject to statutory constraints, detail design & design development Structural Design: Subject to structural input & coordination Services Design: Subject to services input & coordination Fire Strategy: Subject to fire input & coordination

Hybrid Application Boundary

Land Owned by CT

— Detail Application Boundary

Note: Indicative Outline Buildings: E, F, E/F, G, H & J shown faded





BroadwayMalyan^{вм}

4 Pear Place London SE1 8BT

T: +44 (0)20 7261 4200 F: +44 (0)20 7261 4300 E: Lon@BroadwayMalyan.com

www.BroadwayMalyan.com

Weston Homes

Anglia Square

Norwich

Masterplan

Level 04

For Planning

15.07.22 1:500@A1 BM ZZ-04-DR-A-01-0104 D0-2



Reproduced by permission of Ordnance Survey on behalf of HMSO © CROWN COPYRIGHT and database right 2008 All rights reserved Ordnance Survey Licence number AL 1000 22432 Broadway Malyan Limited

The survey information shown on this drawing is based on a topographical survey prepared by a third party and Broadway Malyan Limited accept no responsibility for the accuracy or completeness of the survey.

Drawings to be read in conjunction with the associated Design & Access Statement, associated consultant desin team documents & reports and landscape information

Landscape shown is for illustrative purposes only. For detailed landscape information, please refer to the landscape information & documents.



General Notes

All figures and areas are approximate only and subject to statutory constraints, detail design & design development Structural Design: Subject to structural input & coordination Services Design: Subject to services input & coordination Fire Strategy: Subject to fire input & coordination

Hybrid Application Boundary

Land Owned by CT

— Detail Application Boundary

Note: Indicative Outline Buildings: E, F, E/F, G, H & J shown faded





BroadwayMalyan^{вм}

4 Pear Place London SE1 8BT

T: +44 (0)20 7261 4200 F: +44 (0)20 7261 4300 E: Lon@BroadwayMalyan.com

www.BroadwayMalyan.com

Weston Homes

Project
Anglia Square

Norwich

Masterplan Level 05

For Planning

1:500@A1 BM

15.07.22 ZZ-05-DR-A-01-0105 D0-2



Reproduced by permission of Ordnance Survey on behalf of HMSO © CROWN COPYRIGHT and database right 2008 All rights reserved Ordnance Survey Licence number AL 1000 22432 Broadway Malyan Limited

The survey information shown on this drawing is based on a topographical survey prepared by a third party and Broadway Malyan Limited accept no responsibility for the accuracy or completeness of the survey.

Drawings to be read in conjunction with the associated Design & Access Statement, associated consultant desin team documents & reports and landscape information

Landscape shown is for illustrative purposes only. For detailed landscape information, please refer to the landscape information & documents.



General Notes

All figures and areas are approximate only and subject to statutory constraints, detail design & design development Structural Design: Subject to structural input & coordination Services Design: Subject to services input & coordination Fire Strategy: Subject to fire input & coordination

Hybrid Application Boundary

Land Owned by CT

— Detail Application Boundary

Note: Indicative Outline Buildings: E, F, E/F, G, H & J shown faded





BroadwayMalyan^{вм}

4 Pear Place London SE1 8BT

T: +44 (0)20 7261 4200 F: +44 (0)20 7261 4300 E: Lon@BroadwayMalyan.com

www.BroadwayMalyan.com

Weston Homes

^{Project} Anglia Square Norwich

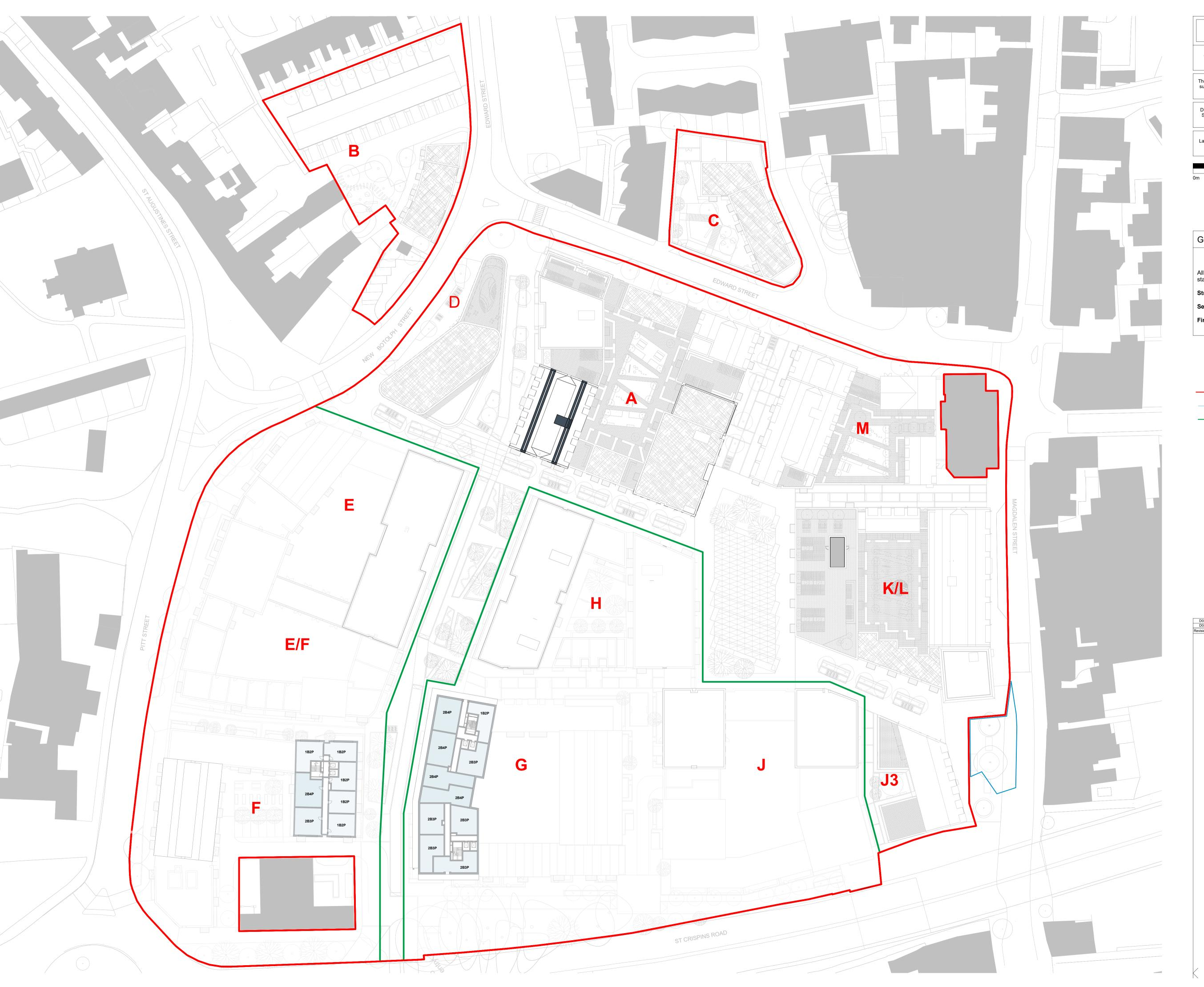
Masterplan

Level 06

For Planning

1:500@A1 BM

15.07.22 ZZ-06-DR-A-01-0106 D0-2

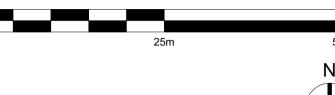


Reproduced by permission of Ordnance Survey on behalf of HMSO © CROWN COPYRIGHT and database right 2008 All rights reserved Ordnance Survey Licence number AL 1000 22432 Broadway Malyan Limited

The survey information shown on this drawing is based on a topographical survey prepared by a third party and Broadway Malyan Limited accept no responsibility for the accuracy or completeness of the survey.

Drawings to be read in conjunction with the associated Design & Access Statement, associated consultant desin team documents & reports and landscape information

Landscape shown is for illustrative purposes only. For detailed landscape information, please refer to the landscape information & documents.



General Notes

All figures and areas are approximate only and subject to statutory constraints, detail design & design development Structural Design: Subject to structural input & coordination Services Design: Subject to services input & coordination Fire Strategy: Subject to fire input & coordination

Hybrid Application Boundary

Land Owned by CT

— Detail Application Boundary

Note: Indicative Outline Buildings: E, F, E/F, G, H & J shown faded





BroadwayMalyan^{вм}

4 Pear Place London SE1 8BT

T: +44 (0)20 7261 4200 F: +44 (0)20 7261 4300 E: Lon@BroadwayMalyan.com

www.BroadwayMalyan.com

Weston Homes

Anglia Square Norwich

Masterplan Level 07

For Planning

1:500@A1 BM 15.07.22

ZZ-07-DR-A-01-0107 D0-2



Reproduced by permission of Ordnance Survey on behalf of HMSO © CROWN COPYRIGHT and database right 2008 All rights reserved Ordnance Survey Licence number AL 1000 22432 Broadway Malyan Limited

The survey information shown on this drawing is based on a topographical survey prepared by a third party and Broadway Malyan Limited accept no responsibility for the accuracy or completeness of the survey.

Drawings to be read in conjunction with the associated Design & Access Statement, associated consultant desin team documents & reports and landscape information

Landscape shown is for illustrative purposes only. For detailed landscape information, please refer to the landscape information & documents.



General Notes

All figures and areas are approximate only and subject to statutory constraints, detail design & design development Structural Design: Subject to structural input & coordination Services Design: Subject to services input & coordination Fire Strategy: Subject to fire input & coordination

Hybrid Application Boundary

Land Owned by CT

— Detail Application Boundary

Note: Indicative Outline Buildings: E, F, E/F, G, H & J shown faded





4 Pear Place London SE1 8BT

T: +44 (0)20 7261 4200 F: +44 (0)20 7261 4300 E: Lon@BroadwayMalyan.com

www.BroadwayMalyan.com

Weston Homes

Anglia Square Norwich

Masterplan Level B01

For Planning

1:500@A1 BM

15.07.22 ZZ-99-DR-A-01-0099 D0-2



Reproduced by permission of Ordnance Survey on behalf of HMSO © CROWN COPYRIGHT and database right 2008 All rights reserved Ordnance Survey Licence number AL 1000 22432 Broadway Malyan Limited

The survey information shown on this drawing is based on a topographical survey prepared by a third party and Broadway Malyan Limited accept no responsibility for the accuracy or completeness of the survey.

Drawings to be read in conjunction with the associated Design & Access Statement, associated consultant desin team documents & reports and landscape information

Landscape shown is for illustrative purposes only. For detailed landscape information, please refer to the landscape information & documents.



General Notes

All figures and areas are approximate only and subject to statutory constraints, detail design & design development Structural Design: Subject to structural input & coordination Services Design: Subject to services input & coordination Fire Strategy: Subject to fire input & coordination

Hybrid Application Boundary

Land Owned by CT

— Detail Application Boundary

Note: Indicative Outline Buildings: E, F, E/F, G, H & J shown faded





BroadwayMalyan^{вм}

4 Pear Place London SE1 8BT

T: +44 (0)20 7261 4200 F: +44 (0)20 7261 4300 E: Lon@BroadwayMalyan.com

www.BroadwayMalyan.com

Weston Homes

Anglia Square

Norwich

Masterplan Roof Level

For Planning

1:500@A1 BM 15.07.22

ZZ-99-DR-A-01-0199 D0-2